# Crop Report

#### For the Period July 9 to July 15, 2024

Published by the Ministry of Agriculture ISSN Report number 11, July 18, 2024

A week of warmer weather and reduced rainfall has accelerated crop advancement and enabled haying operations to progress throughout the province. With the forecasted heat over the next week many regions are hoping for moisture to help support crop development, reduce crop stress and sustain topsoil moisture conditions.

Many areas across the province received reduced to trace amounts of moisture, but a few isolated storms did move through the province and brought hail, wind and heavy rainfall. The highest rain recorded over the past week was in the Macklin area at 48 mm. This was followed by the Arborfield area at 40 mm. The Duck Lake and Choiceland areas received 33 mm.

#### One year ago

Warm weather helped many producers progress through their haying operations with 71 per cent of the province's first cut of hay being baled or silage. Producers are estimating hay yields are comparable with the five-year average. Crop damage this past week is mostly due to dry conditions and grasshoppers.

Follow the 2024 Crop Report on Twitter @SKAgriculture

Reduced precipitation and increased temperatures continue to reduce topsoil moisture throughout the province. Currently, cropland topsoil moisture is rated as four per cent surplus, 77 per cent adequate, 17 per cent short and two per cent very short. Hayland topsoil moisture is reported at three per cent surplus, 76 per cent adequate, 18 per cent short and three per cent very short. Pasture topsoil moisture is three per cent surplus, 71 per cent adequate, 22 per cent short and four per cent very short.

Recent warmer weather has allowed for quicker crop development with more crops moving closer to their normal stages of development as compared to previous weeks. Ninety per cent of fall cereals are at normal stages of development for this time of year. Sixty-eight per cent of spring cereals are at normal stages of development, while 27 per cent are falling

Provincial Crop Development-July 15, 2024						
Crop % Ahead % Normal % Beh						
Fall Cereals	6%	90%	4%			
Spring Cereals	5%	68%	27%			
Oilseeds	4%	66%	30%			
Pulse Crops	4%	78%	18%			
Perennial Forage	7%	77%	16%			
Annual Forage	7%	76%	17%			

behind the normal stages of development. Sixty-six per cent of oilseeds are at normal stages of development, while 30 per cent are falling behind the normal stages of development. Seventy-eight per cent of pulse crops are at normal stages of development, while 18 per cent are falling behind the normal stages of development.

For further information, contact Meghan Rosso, MSc, PAg,
Crops Extension Specialist, Regional Services Branch,
Toll Free: 1-866-457-2377 or 306-694-3721, Email: cropreport@gov.sk.ca.
Also available on the Ministry of Agriculture website at saskatchewan.ca/crop-report.







# Crop Report

#### For the Period July 9 to July 15, 2024

Published by the Ministry of Agriculture ISSN Report number 11, July 18, 2024

Seventy-seven per cent of perennial forages and 76 per cent of annual forages are at the normal stages of development for this time of year.

Currently, 26 per cent of the province's first cut of hay has been baled or silaged with 32 per cent of hay cut and waiting to cure and 42 per cent still standing. Initial reports are estimating provincial hay yields at 1.73 tons/acre. This is above the five-year average of 1.01 tons/ac and the 10-year average of 1.13 tons/acre. Producers are estimating silage yield at 4.98 tons/acre. Overall hay quality is rated at 28 per cent excellent, 65 per cent good and seven per cent fair. Producers in some regions are not anticipating a second cut of hay this year unless rain is received.

Producers in the southwest portion of the province, along with a few areas in the southeast, are reporting minor to moderate crop damage in relation to lack of moisture occurring within these regions. The increased heat that is forecasted will cause further crop deterioration if moisture is not received. Additional crop damage this past week is mainly due to gophers, grasshoppers, hail, heat and wind. Overall, pest pressure is remaining lower throughout many regions, but producers are continuing to monitor their fields for any changes. Fungicides are continuing to be applied to either suppress disease that has already developed or proactively to reduce disease development.

Over the upcoming weeks, producers will be busy finishing fungicide spraying, haying operations and getting equipment ready for harvest. Producers are reminded to keep safety top of mind while working. For any crop or livestock questions, producers are encouraged to call the Agriculture Knowledge Centre, Toll Free: 1-866-457-2377.

For further information, contact Meghan Rosso, MSc, PAg, Crops Extension Specialist, Regional Services Branch, Toll Free: 1-866-457-2377 or 306-694-3721, Email: cropreport@gov.sk.ca. Also available on the Ministry of Agriculture website at saskatchewan.ca/crop-report.







### Crop Development (for the period of July 9 to July 15, 2024)

Provincial							
Crop % Ahead % Normal % Behind							
Fall Cereals	6%	90%	4%				
Spring Cereals	5%	68%	27%				
Oilseeds	4%	66%	30%				
Pulse Crops	4%	78%	18%				
Perennial Forage	7%	77%	16%				
Annual Forage	7%	76%	17%				

Southeast Saskatchewan						
Crop % Ahead % Normal % Beh						
Fall Cereals	12%	80%	8%			
Spring Cereals	13%	64%	23%			
Oilseeds	13%	62%	25%			
Pulse Crops	14%	71%	15%			
Perennial Forage	20%	67%	13%			
Annual Forage	18%	63%	19%			

Southwest Saskatchewan							
Crop % Ahead % Normal % Behi							
Fall Cereals	14%	82%	4%				
Spring Cereals	5%	73%	22%				
Oilseeds	2%	80%	18%				
Pulse Crops	3%	82%	15%				
Perennial Forage	2%	89%	9%				
Annual Forage	1%	96%	3%				

East-central Saskatchewan						
Crop	% Ahead	% Normal	% Behind			
Fall Cereals	5%	94%	1%			
Spring Cereals	1%	75%	24%			
Oilseeds	1%	73%	26%			
Pulse Crops	1%	86%	13%			
Perennial Forage	22%	60%	18%			
Annual Forage	32%	56%	12%			

West-central Saskatchewan							
Crop % Ahead % Normal % Behind							
Fall Cereals	2%	98%	0%				
Spring Cereals	3%	67%	30%				
Oilseeds	1%	70%	29%				
Pulse Crops	3%	72%	25%				
Perennial Forage	2%	77%	21%				
Annual Forage	0%	81%	19%				

Northeast Saskatchewan						
Crop % Ahead % Normal %						
Fall Cereals	3%	95%	2%			
Spring Cereals	2%	61%	37%			
Oilseeds	2%	55%	43%			
Pulse Crops	2%	73%	25%			
Perennial Forage	5%	85%	10%			
Annual Forage	6%	74%	20%			

Northwest Saskatchewan							
Crop % Ahead % Normal % Behind							
Fall Cereals	0%	100%	0%				
Spring Cereals	5%	61%	34%				
Oilseeds	5%	59%	36%				
Pulse Crops	4%	90%	6%				
Perennial Forage	0%	70%	30%				
Annual Forage	0%	75%	25%				

### Estimated Provincial Hay Yields (tons/acre) - July 15, 2024

Provincial Hay Yields (tons/ac)						
Alfalfa Brome Hay Tame Hay Baled Forage Greenfeed						
Dryland	1.86	1.73	1.54	1.77	2.51	
Irrigated Land	1.83	1.56	1.18	0.22	0.31	

Southeast Saskatchewan Hay Yields (tons/ac)						
Alfalfa Brome Hay Tame Hay Baled Forage Greenfeed						
Dryland	1.58	1.60	1.48	1.70	2.31	
Irrigated Land	0.00	0.00	0.00	0.00	0.00	

Southwest Saskatchewan Hay Yields (tons/ac)						
Alfalfa Brome Hay Tame Hay Baled Forage Greenfeed						
Dryland	1.90	1.57	1.35	2.00	2.54	
Irrigated Land	3.70	2.87	2.60	No Response(s)	No Response(s)	

East-central Saskatchewan Hay Yields (tons/ac)								
Alfalfa Brome Hay Tame Hay Baled Forage Greenfeed								
<b>Dryland</b> 1.97 2.02 1.83 2.24 2.70								
Irrigated Land	2.60	,						

West-central Saskatchewan Hay Yields (tons/ac)								
	Alfalfa	Brome Hay	Tame Hay	Baled Forage	Greenfeed			
Dryland	2.17	1.86	2.31	1.25	1.96			
Irrigated Land	2.00	1.50	1.40	1.40	2.00			

Northeast Saskatchewan Hay Yields (tons/ac)								
	Alfalfa	Brome Hay	Tame Hay	Baled Forage	Greenfeed			
Dryland	1.85	1.86	1.45	1.24	1.74			
Irrigated Land	0.00	0.00	0.00	0.00	0.00			

Northwest Saskatchewan Hay Yields (tons/ac)								
	Alfalfa	Brome Hay	Tame Hay	Baled Forage	Greenfeed			
Dryland	1.98	2.01	1.65	No Response(s)	2.50			
Irrigated Land	No Response(s)							

#### Southeastern Saskatchewan:

- Census Division 1 Carnduff, Estevan, Lampman, Redvers and Stoughton areas
- Census Division 2 Avonlea, Fillmore, Minton, Radville and Weyburn areas
- Census Division 5 Broadview, Esterhazy, Melville and Moosomin areas
- Census Division 6 Belle Plaine, Cupar, Lumsden, Indian Head, Regina and Rouleau areas

With warmer and drier conditions throughout much of the region over the past week, producers are busy with haying operations and spraying fungicides. In the coming weeks, producers will continue to monitor for pest and disease development, along with getting harvest equipment ready.

Limited rain fell throughout much of the region over the past week except for a few smaller areas within the region. The highest rain fell in the Saltcoats area at 19 mm. The Alida and Carnduff areas both received 15 mm over the past week and the Ituna area received 13 mm. Areas within the region need rain to support continued crop development.

Reduced precipitation and increased temperatures continue to reduce topsoil moisture throughout the region. Currently, cropland topsoil moisture is rated as 10 per cent surplus, 69 per cent adequate, 19 per cent short and two per cent very short. Hayland topsoil moisture is reported at two per cent surplus, 76 per cent adequate, 19 per cent short and three per cent very short. Pasture topsoil moisture is one per cent surplus, 70 per cent adequate, 26 per cent short and three per cent very short.

Recent warmer weather has allowed for quicker crop development with more crops moving closer to their normal stages of development for this time of year as compared to previous weeks. Currently, oilseeds and spring cereals are still showing to be the furthest behind in their stages of development.

Southeast Saskatchewan Crop Development							
Crop	% Ahead	% Normal	% Behind				
Fall Cereals	12%	80%	8%				
Spring Cereals	13%	64%	23%				
Oilseeds	13%	62%	25%				
Pulse Crops	14%	71%	15%				
Perennial Forage	20%	67%	13%				
Annual Forage	18%	63%	19%				

Haying operations have progressed rapidly throughout the region with the drier weather. Twenty-five per cent of the hay crop has received its first cut with 22 per cent baled or silaged. Hay quality is rated as 26 per cent excellent, 66 per cent good and eight per cent fair. Initial estimates of dryland hay yields indicate alfalfa at 1.58 tons/acre, brome hay at 1.60 tons/acre, tame hay at 1.48 tons/acre, baled forage at 1.70 tons/acre and greenfeed at 2.31 tons/acre. Silage yields are estimated to be 5.70 tons/acre.

Areas of crop damage over the past week can be attributed to hail, gophers, grasshoppers, heat and lack of moisture. Producers are continuing to monitor aphid pressure in their fields as well. Disease has been noted in some areas with producers applying fungicides to suppress disease already present, along with many proactively spraying to manage disease from developing.

#### Southwestern Saskatchewan:

- Census Division 3 Assiniboia, Gravelbourg, Mankota, Ponteix and Rockglen areas
- Census Division 4 Cadillac, Consul, Eastend, Maple Creek and Val Marie areas
- Census Division 7 Beechy, Central Butte, Craik, Herbert, Hodgeville and Moose Jaw areas
- Census Division 8 Cabri, Elrose, Fox Valley, Leader, Swift Current and Tompkins areas

With warmer and drier conditions throughout the region over the past week, producers are busy with haying operations and spraying fungicides. In the coming weeks, producers will continue to monitor for pest and disease development, along with getting harvest equipment ready.

Limited rain fell throughout much of the region over the past week except for a few smaller areas within the region. The highest rain fell in the Richmound area at 17 mm. The Kyle and Moose Jaw areas both received 15 mm over the past week and the Shaunavon area received 13 mm. Many areas throughout the region are in desperate need of rain to support continued crop development and alleviate crop stress.

Reduced precipitation and increased temperatures continue to deplete topsoil moisture within the region. Currently, cropland topsoil moisture is rated as 51 per cent adequate, 41 per cent short and eight per cent very short. Hayland topsoil moisture is reported at 47 per cent adequate, 38 per cent short and 15 per cent very short. Pasture topsoil moisture is 43 per cent adequate, 40 per cent short and 17 per cent very short.

Crop development remains relatively unchanged as compared to previous weeks, with the majority of crops falling into the normal stages of development for this time of year. Fall cereals have shown a larger increase in the per cent that are moving ahead in their normal stages of development for this time of year.

Southwest Saskatchewan Crop Development							
Crop	% Ahead	% Normal	% Behind				
Fall Cereals	14%	82%	4%				
Spring Cereals	5%	73%	22%				
Oilseeds	2%	80%	18%				
Pulse Crops	3%	82%	15%				
Perennial Forage	2%	89%	9%				
Annual Forage	1%	96%	3%				

Haying operations have progressed rapidly throughout the region with the drier weather. Thirty-six per cent of the hay crop has received its first cut with 34 per cent baled or silaged. Hay quality is rated as 29 per cent excellent, 66 per cent good and five per cent fair. Initial estimates of dryland hay yields indicate alfalfa at 1.90 tons/acre, brome hay at 1.57 tons/acre, tame hay at 1.35 tons/acre, baled forage at 2.00 tons/acre and greenfeed at 2.54 tons/acre. Initial estimates of irrigated hay yields indicate alfalfa at 3.70 tons/acre, brome hay at 2.87 tons/acre and tame hay at 2.60 tons/acre. Silage yields are estimated to be 8.25 tons/acre.

Minor to moderate crop damage was reported for gophers, grasshoppers, heat and lack of moisture. Producers in many areas within the region indicate that crops are under stress from the hot, dry conditions and if moisture is not received soon crops will deteriorate. Smaller areas of crop damage were reported over the past week due to hail. Producers continue to monitor aphid and cabbage seedpod weevil pressure in their fields. Disease

has been noted in some areas with producers applying fungicides to suppress disease already present, along with some proactively spraying to manage disease from developing.

#### **East-Central Saskatchewan:**

- Census Division 9 Calder, Canora, Pelly, Preeceville, Sheho and Yorkton areas
- Census Division 10 Foam Lake, Kelliher, Leroy, Raymore and Wadena areas
- Census Division 11 Davidson, Colonsay, Langham, Lanigan, Nokomis, Outlook and Saskatoon areas

With warmer and drier conditions throughout much of the region over the past week, producers are busy spraying fungicides and continuing with haying operations. In the coming weeks, producers will continue to monitor for pest and disease development, along with getting harvest equipment ready.

Rainfall was variable over the past week with many areas receiving reduced amounts and some areas receiving no rainfall. The highest rain fell in the Saskatoon area at 29 mm followed by the Pelly area at 20 mm. The Jedburgh area received 17 mm and the Foam Lake area received 14 mm over the past week. Areas in the region need rain to support continued crop development.

Reduced precipitation and increased temperatures have reduced topsoil moisture throughout the region. Currently, cropland topsoil moisture is rated as eight per cent surplus, 81 per cent adequate and 11 per cent short. Hayland topsoil moisture is reported at 11 per cent surplus, 80 per cent adequate and nine per cent short. Pasture topsoil moisture is 10 per cent surplus, 68 per cent adequate and 22 per cent short.

Recent warmer weather has allowed for quicker crop development with more crops moving closer to their normal stages of development for this time of year as compared to previous weeks. Currently, oilseeds and spring cereals are still showing to be the furthest behind in their stages of development.

East-Central Saskatchewan Crop								
Crop	% Ahead % Normal % Behind							
Fall Cereals	5%	94%	1%					
Spring Cereals	1%	75%	24%					
Oilseeds	1%	73%	26%					
Pulse Crops	1%	86%	13%					
Perennial Forage	22%	60%	18%					
Annual Forage	32%	56%	12%					

Haying operations have progressed throughout the region with the drier weather. Twenty-six per cent of the hay crop has received its first cut with 24 per cent baled or silaged. Hay quality is rated as 35 per cent excellent, 56 per cent good and nine per cent fair. Initial estimates of dryland hay yields indicate alfalfa at 1.97 tons/acre, brome hay at 2.02 tons/acre, tame hay at 1.83 tons/acre, baled forage at 2.24 tons/acre and greenfeed at 2.70 tons/acre. Initial estimates of irrigated hay yields indicate alfalfa at 2.60 tons/acre and brome hay at 3.00 tons/acre. Silage yields are estimated to be 3.55 tons/acre.

Areas within the region reported minor to moderate damage from hail and wind with some producers indicating lodging in cereals due to high wind events. Excess moisture continues to cause crop damage with low lying areas still holding water from past heavy rain events. Minor crop damage was reported for gophers, grasshoppers, heat and lack of moisture. Producers are continuing to monitor aphid pressure in their fields as well. Disease has been noted in some areas with producers applying fungicides to suppress

disease already present along with some proactively spraying to manage disease from developing.

#### **West-Central Saskatchewan:**

- Census Division 12 Biggar, Delisle, Rosetown and Sonningdale areas
- Census Division 13 Cut Knife, Kerrobert, Kindersley, Macklin, Plenty and Wilkie areas

Producers are busy spraying fungicides and continuing with haying operations as the weather allows. In the coming weeks, producers will continue to monitor for pest and disease development, along with getting harvest equipment ready.

Rainfall was variable throughout the region with some areas receiving trace amounts of precipitation and other areas receiving increased amounts and hail. The highest amount of rain fell in the Macklin area at 48 mm followed by the Battleford area at 29 mm. The Sonningdale area received 26 mm and the Dinsmore area, 24 mm. Areas in the region will need rain soon to support continued crop development.

Reduced precipitation and increased temperatures have reduced topsoil moisture throughout the region. Currently, cropland topsoil moisture is rated as one per cent surplus, 87 per cent adequate and 12 per cent short. Hayland topsoil moisture is reported at one per cent surplus, 87 per cent adequate and 12 per cent short. Pasture topsoil moisture is one per cent surplus, 85 per cent adequate, 13 per cent short and one per cent very short.

Recent warmer weather has allowed for quicker crop development with more crops moving closer to their normal stages of development for this time of year as compared to previous weeks. Currently, spring cereals and oilseeds are still showing to be the furthest behind in their stages of development.

West-Central Saskatchewan Crop								
Crop % Ahead % Normal % Behind								
Fall Cereals	2%	98%	0%					
Spring Cereals	3%	67%	30%					
Oilseeds	1%	70%	29%					
Pulse Crops	3%	72%	25%					
Perennial Forage	2%	77%	21%					
Annual Forage	0%	81%	19%					

Haying operations have progressed throughout the region. Thirty-six per cent of the hay crop has received its first cut with 20 per cent baled or silaged. Hay quality is rated as 23 per cent excellent, 70 per cent good and seven per cent fair. Initial estimates of dryland hay yields indicate alfalfa at 2.17 tons/acre, brome hay at 1.86 tons/acre, tame hay at 2.31 tons/acre, baled forage at 1.25 tons/acre and greenfeed at 1.96 tons/acre. Initial estimates of irrigated hay yields indicate alfalfa at 2.00 tons/acre, brome hay at 1.50 tons/acre, tame hay at 1.40 tons/acre, baled forage at 1.40 tons/acre and greenfeed at 2.00 tons/acre. Silage yields are estimated to be 4.63 tons/acre.

Areas within the region reported minor to severe damage from hail and wind. Excess moisture continues to cause crop damage in low lying areas in parts of the region with other areas indicating crop damage from lack of moisture. Minor to moderate crop damage was reported from grasshoppers and heat with minor crop damage reported from gophers. Disease has been noted in some areas with producers applying fungicides to suppress disease already present along with some proactively spraying to manage disease from developing.

#### Northeastern Saskatchewan:

- Census Division 14 Choiceland, Hudson Bay, Kelvington, Melfort, and Nipawin areas
- Census Division 15 Cudworth, Humboldt, Kinistino, Prince Albert, Rosthern and St. Brieux areas

Producers are busy spraying fungicides and continuing with haying operations as the weather allows. In the coming weeks, producers will continue to monitor for pest and disease development, along with getting harvest equipment ready.

Rainfall was variable throughout the region with some areas reporting heavier rain events. The highest rain recorded over the past week was in the Arborfield area at 40 mm. The Duck Lake and Choiceland areas both received 33 mm and the Prince Albert area received 30 mm.

Reductions to topsoil moisture were observed throughout the region over the past week. Currently, cropland topsoil moisture is rated as six per cent surplus, 88 per cent adequate and six per cent short. Hayland topsoil moisture is reported at four per cent surplus, 87 per cent adequate and nine per cent short. Pasture topsoil moisture is three per cent surplus, 88 per cent adequate and nine per cent short.

Recent warmer weather has allowed for quicker crop development with more crops moving closer to their normal stages of development for this time of year as compared to previous weeks. Currently, oilseeds and spring cereals are still showing to be the furthest behind in their stages of development.

Northeast Saskatchewan Crop Development								
Crop	% Ahead % Normal % Behin							
Fall Cereals	3%	95%	2%					
Spring Cereals	2%	61%	37%					
Oilseeds	2%	55%	43%					
Pulse Crops	2%	73%	25%					
Perennial Forage	5%	85%	10%					
Annual Forage	6%	74%	20%					

Haying operations have progressed throughout the region. Thirty-nine per cent of the hay crop has received its first cut with 18 per cent baled or silaged. Hay quality is rated as 23 per cent excellent, 60 per cent good, 15 per cent fair and two per cent poor. Initial estimates of dryland hay yields indicate alfalfa at 1.85 tons/acre, brome hay at 1.86 tons/acre, tame hay at 1.45 tons/acre, baled forage at 1.24 tons/acre and greenfeed at 1.74 tons/acre. Silage yields are estimated to be 4.00 tons/acre.

Areas within the region reported minor to moderate damage from hail and wind. Some producers indicate lodging in cereals due to high wind and heavy rainfall events. Excess moisture continues to cause crop damage in low lying areas in parts of the region with drowned out areas from previous rains reducing yield potential. Minor crop damage was reported from heat, grasshoppers and gophers. Disease has been noted in some areas with producers applying fungicides to suppress disease already present along with some proactively spraying to manage disease from developing.

#### Northwestern Saskatchewan:

- Census Division 16 Blaine Lake, Canwood, North Battleford, Radisson and Spiritwood areas
- Census Division 17 Glaslyn, Maidstone, Meadow Lake, Pierceland and St. Walburg areas

Producers are busy spraying fungicides and continuing with haying operations as the weather allows. In the coming weeks, producers will continue to monitor for pest and disease development, along with getting harvest equipment ready.

Rainfall was widespread but with variable amounts throughout the region over the past week. The highest rain recorded fell in the Barthel area at 29 mm. The Frenchman Butte area received 26 mm followed by the Meadow Lake area at 23 mm. The Hafford and Speers areas received 11 mm of rain over the past week.

Reductions to topsoil moisture were observed throughout the region over the past week. Currently, cropland topsoil moisture is rated as one per cent surplus, 86 per cent adequate and 13 per cent short. Hayland topsoil moisture is reported at one per cent surplus, 79 per cent adequate and 20 per cent short. Pasture topsoil moisture is one per cent surplus, 77 per cent adequate and 22 per cent short.

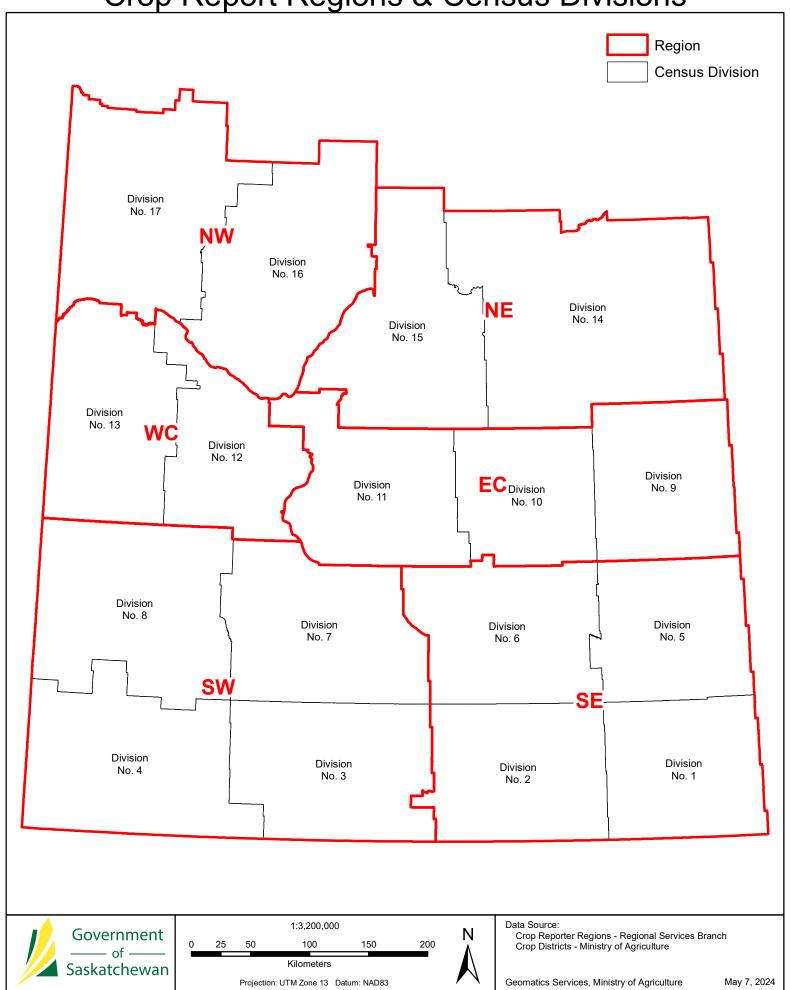
Recent warmer weather has allowed for quicker crop development with more crops moving closer to their normal stages of development for this time of year as compared to previous weeks. Currently, oilseeds and spring cereals are still showing to be the furthest behind in their stages of development.

Northwest Saskatchewan Crop Development								
Crop	% Ahead % Normal % Behi							
Fall Cereals	0%	100%	0%					
Spring Cereals	5%	61%	34%					
Oilseeds	5%	59%	36%					
Pulse Crops	4%	90%	6%					
Perennial Forage	0%	70%	30%					
Annual Forage	0%	75%	25%					

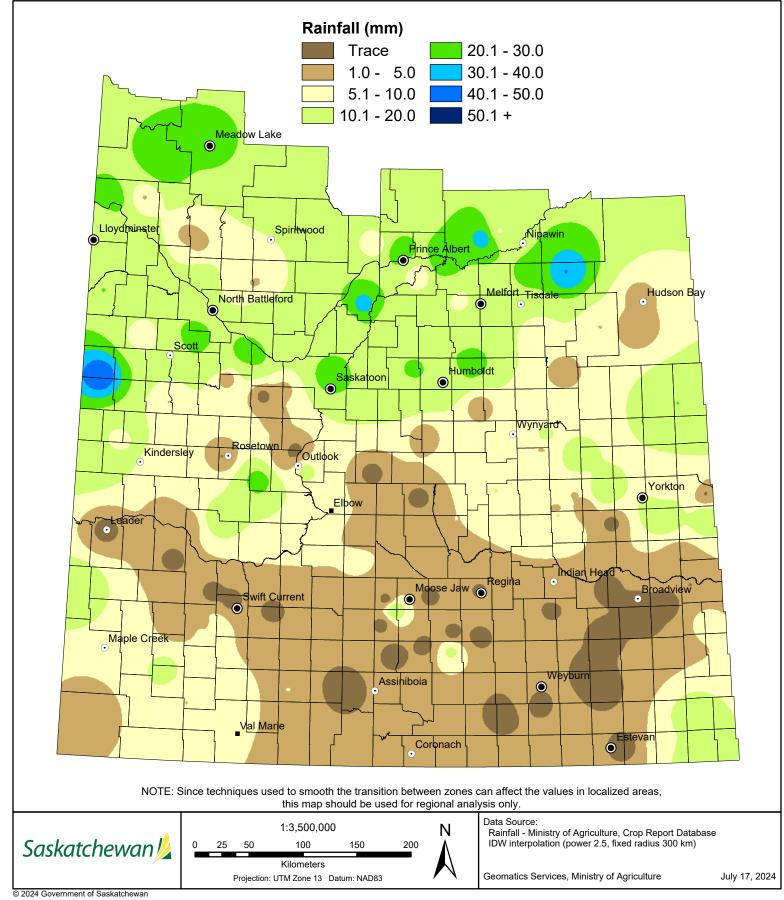
Haying operations have progressed throughout the region. Thirty per cent of the hay crop has received its first cut with 30 per cent baled or silaged. Hay quality is rated as 36 per cent excellent, 62 per cent good and two per cent fair. Initial estimates of dryland hay yields indicate alfalfa at 1.98 tons/acre, brome hay at 2.01 tons/acre, tame hay at 1.65 tons/acre and greenfeed at 2.50 tons/acre. Silage yields are estimated to be 3.75 tons/acre.

Areas within the region reported minor to moderate damage from hail, wind and heat. Producers reported some lodging in crops due to high wind. Excess moisture continues to cause crop damage in low lying areas in parts of the region with other areas indicating crop damage from lack of moisture. Minor crop damage was reported from gophers. Disease has been noted in some areas with producers applying fungicides to suppress disease already present along with some proactively spraying to manage disease from developing.

# Crop Report Regions & Census Divisions



## Weekly Rainfall



### Weekly Rainfall Summary

(reported in millimeters)

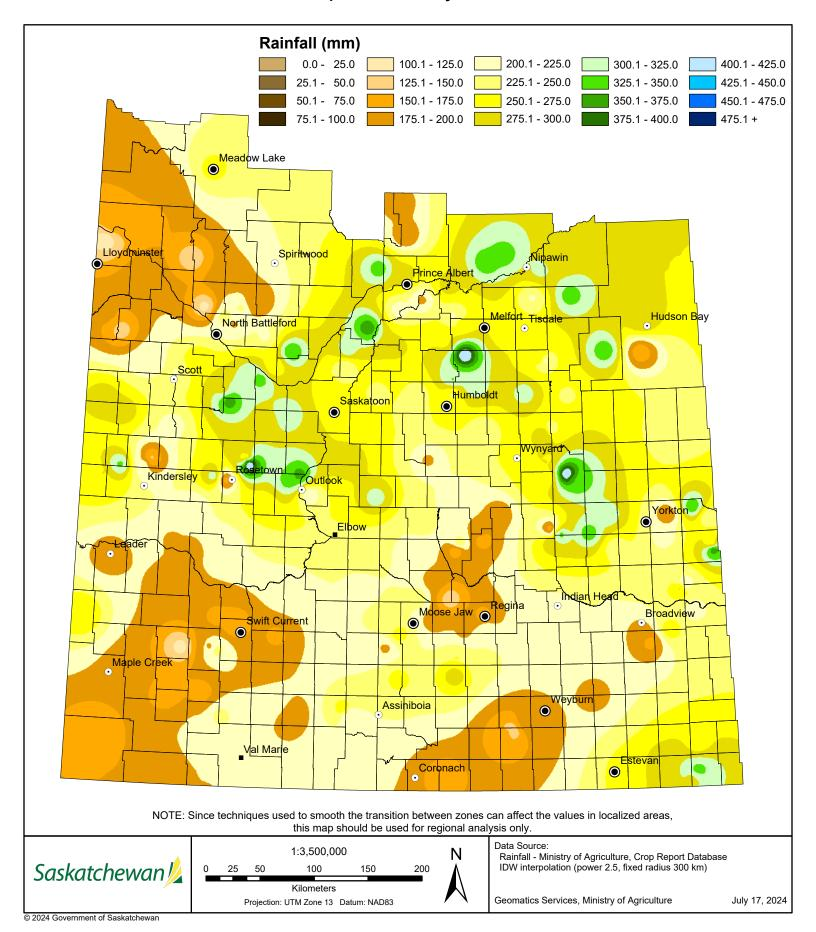
1 inch=25 mm

for the period from July 9 to July 15, 2024

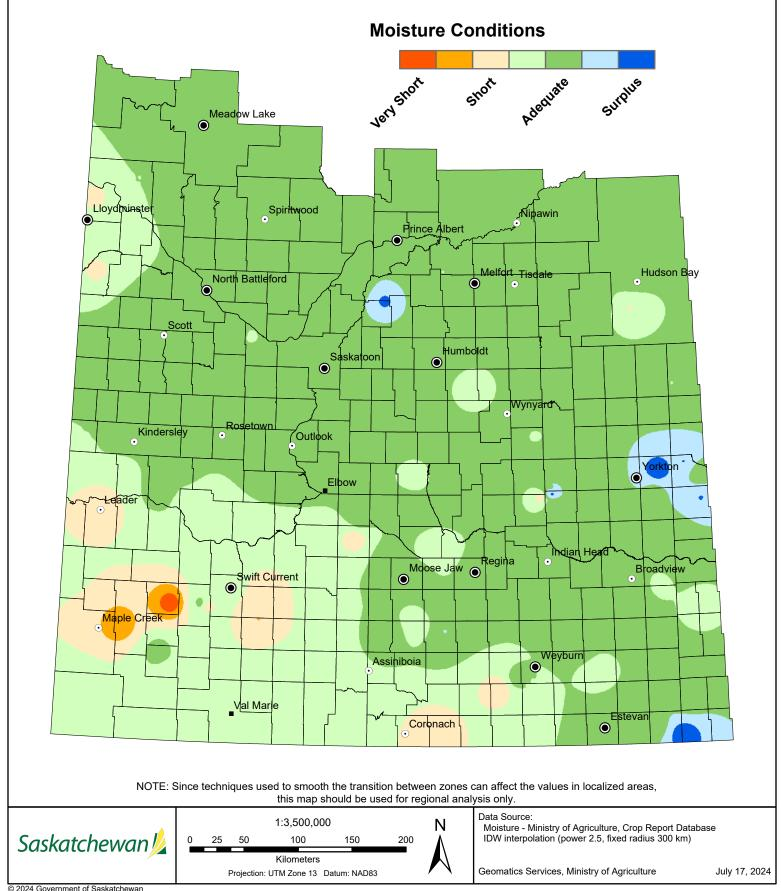
vision         No.           1         65           1         95           1         4           1         3           1         2A           1         2           2         38A           2         67           2         10           2         68           2         100           2         6           3         101           3         73           3         76           4         51           4         78A           4         79A           5         125A           5         125A           5         125A           5         123           5         121           5         215           5         121           5         211           5         211           5         213           5         211           6         129           6         130           6         129           6         130           6         126 <th>KINGSLEY</th> <th>Week  0 0 0 6 15 15 N/A 0 0 2 4 11 N/A 0 0 0 4 5 N/A 2 5 6 8 8 8 13 0 0 0 0 0 1 1 6</th> <th>1-Apr 175 192 258 297 267 294 334 129 160 197 162 189 290 32 141 196 257 272 170 183 212 151 209 164 175 183 212 141 126 168 179 218 218 218 219 219 210 210 211 211 212 213 214 215 216 217 217 218 218 219 210 210 210 210 210 210 210 210</th> <th>8 8 8 8 8 8 8 8 8 8 8 8 8 8 8 8 9 9 9 9</th> <th>No.  137 168 229 231 139 259A 228 138 259 138A 257 142 168A 241 245 243 241A 333 245A 301 331 275 273 246 339 277 246A 337 277A 336 248 307 276B 276</th> <th>SWIFT CURRENT RIVERSIDE MIRY CREEK HAPPYLAND GULL LAKE SNIPE LAKE LACADENA WEBB SNIPE LAKE WEBB MONET ENTERPRISE RIVERSIDE CALDER GARRY WALLACE CALDER CLAYTON GARRY ST. PHILIPS LIVINGSTON INSINGER SLIDING HILLS ITUNA BON ACCORD LEROY EMERALD ITUNA BON ACCORD LINDE EMERALD SASMAN TOUCHWOOD ELFROS FOAM LAKE</th> <th>Week  0 0 0 0 2 2 3 3 10 10 15 17 N/A 1 2 7 9 11 17 18 20 N/A N/A 0 3 4 5 5 6 8 10 11</th> <th>1-Apr 150 150 150 150 171 184 118 197 191 171 205 233 211 268 52 227 337 151 309 233 308 88 216 114 204 326 202 255 236 202 255 236 203 203 203 203 203 203 203 203</th> <th>14 14 14 14 14 14 14 14 14 14 15 15 15 15 15 15 15 15 15 15 15 15 15</th> <th>No.  394A 366 394 395 397 488 397A 428 457 488A 456 486 487 460 429 399 430 372 403A 459 370 402 371A 371 491 371B 369 461A</th> <th>HUDSON BAY KELVINGTON HUDSON BAY PORCUPINE BARRIER VALLEY TORCH RIVER BARRIER VALLEY STAR CITY CONNAUGHT TORCH RIVER ARBORFIELD MOOSE RANGE NIPAWIN PONASS LAKE BIRCH HILLS FLETT'S SPRINGS LAKE LENORE INVERGORDON GRANT ROSTHERN KINISTINO HUMBOLDT FISH CREEK BAYNE BAYNE BUCKLAND BAYNE ST. PETER PRINCE ALBERT</th> <th>Week  2 2 4 5 6 10 10 11 22 33 40 N/A N/A N/A 13 16 16 16 17 22 25 26 29 30 33</th> <th>1-Aph 161</th>	KINGSLEY	Week  0 0 0 6 15 15 N/A 0 0 2 4 11 N/A 0 0 0 4 5 N/A 2 5 6 8 8 8 13 0 0 0 0 0 1 1 6	1-Apr 175 192 258 297 267 294 334 129 160 197 162 189 290 32 141 196 257 272 170 183 212 151 209 164 175 183 212 141 126 168 179 218 218 218 219 219 210 210 211 211 212 213 214 215 216 217 217 218 218 219 210 210 210 210 210 210 210 210	8 8 8 8 8 8 8 8 8 8 8 8 8 8 8 8 9 9 9 9	No.  137 168 229 231 139 259A 228 138 259 138A 257 142 168A 241 245 243 241A 333 245A 301 331 275 273 246 339 277 246A 337 277A 336 248 307 276B 276	SWIFT CURRENT RIVERSIDE MIRY CREEK HAPPYLAND GULL LAKE SNIPE LAKE LACADENA WEBB SNIPE LAKE WEBB MONET ENTERPRISE RIVERSIDE CALDER GARRY WALLACE CALDER CLAYTON GARRY ST. PHILIPS LIVINGSTON INSINGER SLIDING HILLS ITUNA BON ACCORD LEROY EMERALD ITUNA BON ACCORD LINDE EMERALD SASMAN TOUCHWOOD ELFROS FOAM LAKE	Week  0 0 0 0 2 2 3 3 10 10 15 17 N/A 1 2 7 9 11 17 18 20 N/A N/A 0 3 4 5 5 6 8 10 11	1-Apr 150 150 150 150 171 184 118 197 191 171 205 233 211 268 52 227 337 151 309 233 308 88 216 114 204 326 202 255 236 202 255 236 203 203 203 203 203 203 203 203	14 14 14 14 14 14 14 14 14 14 15 15 15 15 15 15 15 15 15 15 15 15 15	No.  394A 366 394 395 397 488 397A 428 457 488A 456 486 487 460 429 399 430 372 403A 459 370 402 371A 371 491 371B 369 461A	HUDSON BAY KELVINGTON HUDSON BAY PORCUPINE BARRIER VALLEY TORCH RIVER BARRIER VALLEY STAR CITY CONNAUGHT TORCH RIVER ARBORFIELD MOOSE RANGE NIPAWIN PONASS LAKE BIRCH HILLS FLETT'S SPRINGS LAKE LENORE INVERGORDON GRANT ROSTHERN KINISTINO HUMBOLDT FISH CREEK BAYNE BAYNE BUCKLAND BAYNE ST. PETER PRINCE ALBERT	Week  2 2 4 5 6 10 10 11 22 33 40 N/A N/A N/A 13 16 16 16 17 22 25 26 29 30 33	1-Aph 161
1       4         1       3         1       2A         1       2         2       38A         2       67         2       100         2       68         2       100         2       6         3       101         3       74         3       106         3       76         4       51         4       79A         4       110         4       77A         4       77A         5       124         5       124         5       124         5       125         5       121         5       215         5       215         5       211         5       213         5       211         6       160         6       129         6       190A         6       190A         6       190A         6       190A         6       159B         6       190A <tr< td=""><td>COALFIELDS ENNISKILLEN RECIPROCITY MOUNT PLEASANT MOUNT PLEASANT LAURIER LAURIER LAURIER WEYBURN HAPPY VALLEY BROKENSHELL ELMSTHORPE CAMBRIA TERRELL STONEHENGE LAKE JOHNSTON WOOD RIVER WHISKA CREEK PINTO CREEK AUVERGNE RENO GRASSY CREEK BONE CREEK ARLINGTON PIAPOT WISE CREEK ARLINGTON CHESTERFIELD KINGSLEY ELCAPO WOLSELEY STANLEY SILVERWOOD LANGENBURG ROCANVILLE</td><td>0 6 15 15 N/A 0 0 0 2 4 11 N/A 0 0 0 4 5 N/A 2 5 6 8 8 8 8 13 0 0 0 0 0 0 0 0 0 0 0 0 0 0 0 0 0 0</td><td>258 297 267 294 334 129 160 197 162 189 290 32 141 196 257 272 170 183 212 151 209 164 175 183 212 141 126 168 179 218 238 262 206</td><td>8 8 8 8 8 8 8 8 8 8 9 9 9 9 9 9 9 9 9 9</td><td>229 231 139 259A 228 138A 259 138A 257 142 168A 241 245 243 241A 333 245A 301 331 275 273 246 339 277 246A 337 277A 336 248 307 276B 276</td><td>MIRY CREEK HAPPYLAND GULL LAKE SNIPE LAKE LACADENA WEBB SNIPE LAKE WEBB MONET ENTERPRISE RIVERSIDE CALDER GARRY WALLACE CALDER CLAYTON GARRY ST. PHILIPS LIVINGSTON INSINGER SLIDING HILLS ITUNA BON ACCORD LEROY EMERALD ITUNA BON ACCORD LINDE EMERALD SASMAN TOUCHWOOD ELFROS</td><td>0 0 2 2 3 3 10 10 15 17 N/A 1 2 7 9 11 17 18 20 N/A N/A 0 3 4 5 5 6 8 10 10 10 10 10 10 10 10 10 10 10 10 10</td><td>171 184 118 197 191 171 205 233 211 268 52 227 337 151 309 233 308 88 216 114 204 326 202 255 236 197 259 259 259 259 259 259 259 259</td><td>14 14 14 14 14 14 14 14 14 14 15 15 15 15 15 15 15 15 15</td><td>394 395 397 488 397A 428 457 488A 456 486 487 367 460 429 399 430 372 403A 459 370 402 371A 371 491 371B 369</td><td>HUDSON BAY PORCUPINE BARRIER VALLEY TORCH RIVER BARRIER VALLEY STAR CITY CONNAUGHT TORCH RIVER ARBORFIELD MOOSE RANGE NIPAWIN PONASS LAKE BIRCH HILLS FLETT'S SPRINGS LAKE LENORE INVERGORDON GRANT ROSTHERN KINISTINO HUMBOLDT FISH CREEK BAYNE BAYNE BUCKLAND BAYNE ST. PETER PRINCE ALBERT</td><td>4 5 6 10 11 22 33 40 N/A N/A 5 6 10 12 13 13 16 16 16 17 22 25 26 29 30</td><td>2852 2900 1881 30442 2962 2942 3152 2613 3001 1787 3942 2552 2373 3022 2212 2311 2602 2343 2277 2744 3172 2451 2451 2451 2451 2451 2451 2451 245</td></tr<>	COALFIELDS ENNISKILLEN RECIPROCITY MOUNT PLEASANT MOUNT PLEASANT LAURIER LAURIER LAURIER WEYBURN HAPPY VALLEY BROKENSHELL ELMSTHORPE CAMBRIA TERRELL STONEHENGE LAKE JOHNSTON WOOD RIVER WHISKA CREEK PINTO CREEK AUVERGNE RENO GRASSY CREEK BONE CREEK ARLINGTON PIAPOT WISE CREEK ARLINGTON CHESTERFIELD KINGSLEY ELCAPO WOLSELEY STANLEY SILVERWOOD LANGENBURG ROCANVILLE	0 6 15 15 N/A 0 0 0 2 4 11 N/A 0 0 0 4 5 N/A 2 5 6 8 8 8 8 13 0 0 0 0 0 0 0 0 0 0 0 0 0 0 0 0 0 0	258 297 267 294 334 129 160 197 162 189 290 32 141 196 257 272 170 183 212 151 209 164 175 183 212 141 126 168 179 218 238 262 206	8 8 8 8 8 8 8 8 8 8 9 9 9 9 9 9 9 9 9 9	229 231 139 259A 228 138A 259 138A 257 142 168A 241 245 243 241A 333 245A 301 331 275 273 246 339 277 246A 337 277A 336 248 307 276B 276	MIRY CREEK HAPPYLAND GULL LAKE SNIPE LAKE LACADENA WEBB SNIPE LAKE WEBB MONET ENTERPRISE RIVERSIDE CALDER GARRY WALLACE CALDER CLAYTON GARRY ST. PHILIPS LIVINGSTON INSINGER SLIDING HILLS ITUNA BON ACCORD LEROY EMERALD ITUNA BON ACCORD LINDE EMERALD SASMAN TOUCHWOOD ELFROS	0 0 2 2 3 3 10 10 15 17 N/A 1 2 7 9 11 17 18 20 N/A N/A 0 3 4 5 5 6 8 10 10 10 10 10 10 10 10 10 10 10 10 10	171 184 118 197 191 171 205 233 211 268 52 227 337 151 309 233 308 88 216 114 204 326 202 255 236 197 259 259 259 259 259 259 259 259	14 14 14 14 14 14 14 14 14 14 15 15 15 15 15 15 15 15 15	394 395 397 488 397A 428 457 488A 456 486 487 367 460 429 399 430 372 403A 459 370 402 371A 371 491 371B 369	HUDSON BAY PORCUPINE BARRIER VALLEY TORCH RIVER BARRIER VALLEY STAR CITY CONNAUGHT TORCH RIVER ARBORFIELD MOOSE RANGE NIPAWIN PONASS LAKE BIRCH HILLS FLETT'S SPRINGS LAKE LENORE INVERGORDON GRANT ROSTHERN KINISTINO HUMBOLDT FISH CREEK BAYNE BAYNE BUCKLAND BAYNE ST. PETER PRINCE ALBERT	4 5 6 10 11 22 33 40 N/A N/A 5 6 10 12 13 13 16 16 16 17 22 25 26 29 30	2852 2900 1881 30442 2962 2942 3152 2613 3001 1787 3942 2552 2373 3022 2212 2311 2602 2343 2277 2744 3172 2451 2451 2451 2451 2451 2451 2451 245
1       3         1       32         1       2         2       38A         2       66         2       10         2       68         2       10         2       68         2       10         3       73         3       106         3       76         4       51         4       79         4       110         4       79A         5       124         5       124         5       124         5       123         5       123         5       123         5       123         5       123         5       123         5       123         5       123         5       123         5       123         5       123         5       123         5       123         5       123         5       123         5       123         6       129	ENNISKILLEN RECIPROCITY MOUNT PLEASANT LAURIER LAURIER LAURIER WEYBURN HAPPY VALLEY BROKENSHELL ELMSTHORPE CAMBRIA TERRELL STONEHENGE LAKE JOHNSTON WOOD RIVER WHISKA CREEK PINTO CREEK AUVERGNE RENO GRASSY CREEK BONE CREEK ARLINGTON PIAPPOT WISE CREEK ARLINGTON CHESTERFIELD KINGSLEY ELCAPO WOLSELEY STANLEY SILVERWOOD LANGENBURG ROCANVILLE	6 15 15 N/A 0 0 0 2 4 11 N/A 0 0 0 4 5 N/A 2 5 6 8 8 8 8 13 0 0 0 0 0 0 0 0 0 0 0 0 0 0 0 0 0 0	297 267 294 334 129 160 197 162 189 290 32 141 196 257 272 170 183 212 151 209 164 175 183 212 141 126 168 179 218 238 262 206	8 8 8 8 8 8 8 8 8 9 9 9 9 9 9 9 9 9 9 9	231 139 259A 228 138 259 138A 257 142 168A 241 245 243 241A 333 245A 301 331 275 273 246A 339 277 246A 337 277A 336 248 307 276B 276	HAPPYLAND GULL LAKE SNIPE LAKE LACADENA WEBB SNIPE LAKE WEBB MONET ENTERPRISE RIVERSIDE CALDER GARRY WALLACE CALDER CLAYTON GARRY ST. PHILIPS LIVINGSTON INSINGER SLIDING HILLS ITUNA BON ACCORD LEROY EMERALD ITUNA BON ACCORD LINDE EMERALD SASMAN TOUCHWOOD ELFROS	0 2 2 3 3 10 15 17 N/A 1 2 7 9 11 17 18 20 N/A N/A 0 3 4 5 5 6 8 10 10 10 10 10 10 10 10 10 10 10 10 10	184 118 197 191 171 205 233 211 268 52 227 337 151 309 233 308 88 216 114 204 326 202 255 236 197 259 256	14 14 14 14 14 14 14 14 14 15 15 15 15 15 15 15 15 15	395 397 488 397A 428 457 488A 456 486 487 367 460 429 399 430 372 403A 459 370 402 371A 371 491 371B 369	PORCUPINE BARRIER VALLEY TORCH RIVER BARRIER VALLEY STAR CITY CONNAUGHT TORCH RIVER ARBORFIELD MOOSE RANGE NIPAWIN PONASS LAKE BIRCH HILLS FLETT'S SPRINGS LAKE LENORE INVERGORDON GRANT ROSTHERN KINISTINO HUMBOLDT FISH CREEK BAYNE BAYNE BUCKLAND BAYNE ST. PETER PRINCE ALBERT	5 6 10 10 11 22 33 40 N/A N/A N/A 5 6 10 12 13 13 16 16 16 17 22 25 26 29 30	29C 1811 3040 29ee 2422 1992 2944 3159 2663 3001 1787 2455 237 302 221 231 2662 2343 227 274 1883 2492 2492 2492 2492 2492 2492 2492 249
1       32         1       2A         1       2         2       38A         2       67         2       10         2       68         2       100         2       6         3       101         3       74         3       76         4       51         4       79         4       110         4       79A         5       124         5       124         5       125A         5       123         5       121         5       123         5       121         5       123         5       121         5       123         5       121         6       129         6       130         6       159         6       190A         6       156         6       221	RECIPROCITY MOUNT PLEASANT MOUNT PLEASANT LAURIER LAURIER WEYBURN HAPPY VALLEY BROKENSHELL ELMSTHORPE CAMBRIA TERRELL STONEHENGE LAKE JOHNSTON WOOD RIVER WHISKA CREEK PINTO CREEK AUVERGNE RENO GRASSY CREEK BONE CREEK ARLINGTON PIAPOT WISE CREEK ARLINGTON CHESTERFIELD KINGSLEY ELCAPO WOLSELEY STANLEY SILVERWOOD LANGENBURG ROCANVILLE	15 15 N/A 0 0 0 2 4 11 N/A 0 0 0 4 5 N/A 2 5 6 8 8 8 13 0 0 0 0 0 0 0 0 0 0 0 0 0 0 0 0 0 0	267 294 334 129 160 197 162 189 290 32 141 196 257 272 170 183 212 151 209 164 175 183 212 141 126 168 179 218 238 262 206	8 8 8 8 8 8 8 8 8 9 9 9 9 9 9 9 9 9 9 9	139 259A 228 138 259 138A 257 142 168A 241 245 243 241A 333 245A 301 331 275 273 246 339 277 246A 337 277A 336 248 307 276B 276	GULL LAKE SNIPE LAKE LACADENA WEBB SNIPE LAKE WEBB MONET ENTERPRISE RIVERSIDE CALDER GARRY WALLACE CALDER CLAYTON GARRY ST. PHILIPS LIVINGSTON INSINGER SLIDING HILLS ITUNA BON ACCORD LEROY EMERALD ITUNA BON ACCORD LINDE EMERALD SASMAN TOUCHWOOD ELFROS	2 2 3 3 10 10 15 17 N/A 1 2 7 9 11 17 18 20 N/A 0 3 4 5 5 6 8 10 10 10 10 10 10 10 10 10 10 10 10 10	118 197 191 171 205 233 211 268 52 227 337 151 309 233 308 88 216 114 204 326 202 255 236 197 259 256	14 14 14 14 14 14 14 14 15 15 15 15 15 15 15 15	397 488 397A 428 457 488A 456 486 487 367 460 429 399 430 372 403A 459 370 402 371A 371 491 371B 369	BARRIER VALLEY TORCH RIVER BARRIER VALLEY STAR CITY CONNAUGHT TORCH RIVER ARBORFIELD MOOSE RANGE NIPAWIN PONASS LAKE BIRCH HILLS FLETT'S SPRINGS LAKE LENORE INVERGORDON GRANT ROSTHERN KINISTINO HUMBOLDT FISH CREEK BAYNE BAYNE BAYNE BUCKLAND BAYNE ST. PETER PRINCE ALBERT	6 10 10 11 22 33 40 N/A N/A N/A 5 6 10 12 13 13 16 16 16 17 22 25 26 29 30	18113044 299224221 31533003301 1782245 245237 3022222 2221 2343227 2744 2745 2745 2745 2745 2745 2745 2
1       2A         1       2         2       38A         2       67         2       100         2       68         2       100         2       6         3       102         3       74         3       106         3       75         3       76         4       51         4       79A         5       125A         5       125A         5       125A         5       125         5       123         5       121         5       121         5       121         5       121         5       121         5       121         5       123         5       121         5       121         6       160         6       129         6       190A         6       190A         6       190A         6       190A         6       190A         6       190A	MOUNT PLEASANT MOUNT PLEASANT LAURIER LAURIER WEYBURN HAPPY VALLEY BROKENSHELL ELMSTHORPE CAMBRIA TERRELL STONEHENGE LAKE JOHNSTON WOOD RIVER WHISKA CREEK PINTO CREEK AUVERGNE RENO GRASSY CREEK BONE CREEK ARLINGTON PIAPOT WISE CREEK ARLINGTON CHESTERFIELD KINGSLEY ELCAPO WOLSELEY STANLEY SILVERWOOD LANGENBURG ROCANVILLE	15 N/A 0 0 0 2 4 11 N/A 0 0 0 4 5 N/A 2 5 8 8 8 13 0 0 0 0 1 1 1 1 1 1 1 1 1 1 1 1 1	294 334 129 160 197 162 189 290 32 141 196 257 272 170 183 212 151 209 164 175 183 212 141 126 168 179 218 238 262 206	8 8 8 8 8 8 8 8 8 9 9 9 9 9 9 9 9 9 9 9	259A 228 138 259 138A 257 142 168A 241 245 243 241A 333 245A 301 331 275 273 246 339 277 246A 337 277A 36 248 307 276B 276	SNIPE LAKE LACADENA WEBB SNIPE LAKE WEBB MONET ENTERPRISE RIVERSIDE CALDER GARRY WALLACE CALDER CLAYTON GARRY ST. PHILIPS LIVINGSTON INSINGER SLIDING HILLS ITUNA BON ACCORD LEROY EMERALD ITUNA BON ACCORD LINDE EMERALD SASMAN TOUCHWOOD ELFROS	2 3 3 10 10 15 17 N/A 1 2 7 9 11 17 18 20 N/A 0 3 4 5 5 6 8 10	197 191 171 205 233 211 268 52 227 337 151 309 233 308 88 216 114 204 326 202 255 236 197 259 256	14 14 14 14 14 14 14 15 15 15 15 15 15 15 15 15 15	488 397A 428 457 4886 486 487 367 460 429 399 430 372 403A 459 370 402 371A 371A 371B 369	TORCH RIVER BARRIER VALLEY STAR CITY CONNAUGHT TORCH RIVER ARBORFIELD MOOSE RANGE NIPAWIN PONASS LAKE BIRCH HILLS FLETT'S SPRINGS LAKE LENORE INVERGORDON GRANT ROSTHERN KINISTINO HUMBOLDT FISH CREEK BAYNE BAYNE BAYNE BUCKLAND BAYNE ST. PETER PRINCE ALBERT	10 10 11 22 33 40 N/A N/A 5 6 10 12 13 13 16 16 16 17 22 25 26 29 30	304/2962 2444/2962 294/3183 3013 301178 245/297 2212 2212 2312 260 234/27 277/27 1813 317/249
1         2           2         38A           2         68           2         100           2         68           2         100           2         6           3         101           3         74           3         76           4         51           4         78A           4         110           4         79A           5         125A           5         124           5         124           5         125           5         121           5         121           5         121           5         121           5         121           6         122           15         183           5         11           6         129           6         130           6         156           6         190A           6         156           6         221	MOUNT PLEASANT LAURIER LAURIER WEYBURN HAPPY VALLEY BROKENSHELL ELMSTHORPE CAMBRIA TERRELL STONEHENGE LAKE JOHNSTON WOOD RIVER WHISKA CREEK PINTO CREEK AUVERGNE RENO GRASSY CREEK BONE CREEK AUVERGNE RENO GRASSY CREEK AUVERGNE BONE CREEK ARLINGTON CHESTERFIELD KINGSLEY ELCAPO WOLSELEY STANLEY SILVERWOOD LANGENBURG ROCANVILLE	N/A 0 0 0 2 4 11 N/A 0 0 0 4 5 N/A 2 5 6 8 8 13 0 0 0 0 1 1 6	334 129 160 197 162 189 290 32 141 196 257 272 170 183 212 151 209 164 175 183 212 141 126 168 179 218 238 262 206	8 8 8 8 8 8 8 9 9 9 9 9 9 9 9 9 9 9 10 10 10 10 10 10 10 10 10 10 10 10 10	228 138 259 138A 257 142 168A 241 245 243 245A 331 275 273 246 339 277 246A 337 277A 336 248 307 276B 276	LACADENA WEBB SNIPE LAKE WEBB MONET ENTERPRISE RIVERSIDE CALDER GARRY WALLACE CALDER CLAYTON GARRY ST. PHILIPS LIVINGSTON INSINGER SLIDING HILLS ITUNA BON ACCORD LEROY EMERALD ITUNA BON ACCORD LINDE EMERALD SASMAN TOUCHWOOD ELFROS	3 3 10 10 15 17 N/A 1 2 7 9 11 17 18 20 N/A 0 3 4 5 5 6 8 10	191 171 205 233 211 268 52 227 337 151 309 233 308 88 216 114 204 326 202 255 236 197 259 256	14 14 14 14 14 14 15 15 15 15 15 15 15 15 15 15	397A 428 457 488A 456 486 487 367 460 429 399 430 372 403A 459 370 402 371A 371 491 371B 369	BARRIER VALLEY STAR CITY CONNAUGHT TORCH RIVER ARBORFIELD MOOSE RANGE NIPAWIN PONASS LAKE BIRCH HILLS FLETT'S SPRINGS LAKE LENORE INVERGORDON GRANT ROSTHERN KINISTINO HUMBOLDT FISH CREEK BAYNE BAYNE BAYNE BUCKLAND BAYNE ST. PETER PRINCE ALBERT	10 11 22 33 40 N/A N/A 5 6 10 12 13 13 16 16 16 17 22 25 26 29 30	296 244 198 299 3111 266 300 300 178 248 233 302 222 237 481 181 311 248
2 38A 2 38 2 67 2 10 2 68 2 100 2 6 3 101 3 73 3 102 3 74 3 106 3 75 3 76 4 51 4 78A 4 108 4 79 4 110 4 77A 4 79A 5 125A 5 125 5 215 5 215 5 123 5 181 5 151 5 122 5 211A 5 213 5 183 6 160 6 129 6 130 6 159B 6 127 6 190A 6 156 6 221	LAURIER LAURIER WEYBURN HAPPY VALLEY BROKENSHELL ELMSTHORPE CAMBRIA TERRELL STONEHENGE LAKE JOHNSTON WOOD RIVER WHISKA CREEK PINTO CREEK AUVERGNE RENO GRASSY CREEK BONE CREEK ARLINGTON PIAPOT WISE CREEK ARLINGTON CHESTERFIELD KINGSLEY ELCAPO WOLSELEY STANLEY SILVERWOOD LANGENBURG ROCANVILLE	0 0 0 2 4 111 N/A 0 0 0 4 5 N/A 2 5 6 8 8 8 13 0 0 0 0 0 0 0 0 0 0 0 0 0 0 0 0 0 0	129 160 197 162 189 290 32 141 196 257 272 170 183 212 151 209 164 175 183 212 141 126 168 179 218 238 262 206	8 8 8 8 8 8 9 9 9 9 9 9 9 9 9 9 10 10 10 10 10 10 10 10 10 10 10 10 10	138 259 138A 257 142 168A 241 245 243 241A 333 245A 301 331 275 273 246A 339 277 246A 337 277A 336 248 307 276B 276	WEBB SNIPE LAKE WEBB MONET ENTERPRISE RIVERSIDE CALDER GARRY WALLACE CALDER CLAYTON GARRY ST. PHILIPS LIVINGSTON INSINGER SLIDING HILLS ITUNA BON ACCORD LEROY EMERALD ITUNA BON ACCORD LINDE EMERALD SASMAN TOUCHWOOD ELFROS	3 10 10 15 17 N/A 1 2 7 9 11 17 18 20 N/A N/A 0 3 4 5 5 6 8 10	171 205 233 211 268 52 227 337 151 309 233 308 88 216 114 204 326 202 255 236 197 259 256	14 14 14 14 14 14 15 15 15 15 15 15 15 15 15 15 15	428 457 488A 456 486 487 367 460 429 399 430 372 403A 459 370 402 371A 371 491 371B 369	STAR CITY CONNAUGHT TORCH RIVER ARBORFIELD MOOSE RANGE NIPAWIN PONASS LAKE BIRCH HILLS FLETT'S SPRINGS LAKE LENORE INVERGORDON GRANT ROSTHERN KINISTINO HUMBOLDT FISH CREEK BAYNE BAYNE BAYNE BUCKLAND BAYNE ST. PETER PRINCE ALBERT	11 22 33 40 N/A N/A N/A 5 6 10 12 13 13 16 16 16 17 22 25 26 29 30	24: 199: 31: 26: 30: 30: 30: 30: 22: 23: 30: 22: 23: 26: 23: 22: 27: 18: 31: 24: 24: 24: 24: 24: 24: 24: 24: 24: 24
2 38 2 67 2 10 2 68 3 101 3 73 3 102 3 74 3 106 3 75 3 76 4 51 4 78A 4 108 4 79 4 110 4 77A 4 79A 5 125A 5 124 5 154A 5 125 5 215 5 215 5 215 5 211 6 160 6 129 6 130 6 129 6 190A 6 196 6 121	LAURIER WEYBURN HAPPY VALLEY BROKENSHELL ELMSTHORPE CAMBRIA TERRELL STONEHENGE LAKE JOHNSTON WOOD RIVER WHISKA CREEK PINTO CREEK AUVERGNE RENO GRASSY CREEK BONE CREEK ARLINGTON PIAPOT WISE CREEK ARLINGTON CHESTERFIELD KINGSLEY ELCAPO WOLSELEY STANLEY SILVERWOOD LANGENBURG ROCANVILLE	0 0 2 4 111 N/A 0 0 0 0 4 5 N/A 2 5 6 8 8 8 13 0 0 0 0 0 0 0 0 0 0 0 0 0 0 0 0 0 0	160 197 162 189 290 32 141 196 257 272 170 183 212 151 209 164 175 183 212 141 126 168 179 218 238 262 206	8 8 8 8 9 9 9 9 9 9 9 9 9 9 10 10 10 10 10 10 10 10 10 10 10 10 10	259 138A 257 142 168A 241 245 243 241A 333 245A 301 331 275 273 246 339 277 246A 337 277A 336 248 307 276B 276	SNIPE LAKE WEBB MONET ENTERPRISE RIVERSIDE CALDER GARRY WALLACE CALDER CLAYTON GARRY ST. PHILIPS LIVINGSTON INSINGER SLIDING HILLS ITUNA BON ACCORD LEROY EMERALD ITUNA BON ACCORD LINDE EMERALD SASMAN TOUCHWOOD ELFROS	10 10 15 17 N/A 1 2 7 9 11 17 18 20 N/A N/A 0 3 4 5 5 6 8 10	205 233 2111 268 52 227 337 151 309 233 308 88 216 114 204 326 202 255 236 197 259 256	14 14 14 14 14 15 15 15 15 15 15 15 15 15 15 15	457 488A 456 486 487 367 460 429 399 430 372 403A 459 370 402 371A 371 491 371B 369	CONNAUGHT TORCH RIVER ARBORFIELD MOOSE RANGE NIPAWIN PONASS LAKE BIRCH HILLS FLETT'S SPRINGS LAKE LENORE INVERGORDON GRANT ROSTHERN KINISTINO HUMBOLDT FISH CREEK BAYNE BAYNE BAYNE BUCKLAND BAYNE ST. PETER PRINCE ALBERT	22 33 40 N/A N/A N/A 5 6 10 12 13 13 16 16 16 17 22 25 26 29 30	199 299 311 266 300 300 177 244 399 255 233 300 222 236 233 266 23 227 188 311 244
2 67 2 10 2 68 2 100 2 6 3 101 3 73 3 102 3 74 3 106 3 75 3 76 4 51 4 78A 4 108 4 79 4 110 4 77A 5 125A 5 124 5 154A 5 155 5 215 5 123 5 181 5 151 5 122 5 211A 6 160 6 129 6 130 6 1598 6 127 6 190A 6 156 6 221	WEYBURN HAPPY VALLEY BROKENSHELL ELMSTHORPE CAMBRIA TERRELL STONEHENGE LAKE JOHNSTON WOOD RIVER WHISKA CREEK PINTO CREEK AUVERGNE RENO GRASSY CREEK BONE CREEK ARLINGTON PIAPOT WISE CREEK ARLINGTON CHESTERFIELD KINGSLEY ELCAPO WOLSELEY STANLEY SILVERWOOD LANGENBURG ROCANVILLE	0 2 4 11 N/A 0 0 0 0 4 5 N/A 2 5 6 8 8 8 13 0 0 0 0 0 0 0 0 1 1 1 1 0 0 0 0 0 0	197 162 189 290 32 141 196 257 272 170 183 212 151 209 164 175 183 212 141 126 168 179 218 238 262 206	8 8 8 8 9 9 9 9 9 9 9 9 9 9 10 10 10 10 10 10 10 10 10 10 10 10 10	138A 257 142 168A 241 245 243 241A 333 245A 301 331 275 273 246 339 277 246A 337 277A 336 248 307 276B 276	WEBB MONET ENTERPRISE RIVERSIDE CALDER GARRY WALLACE CALDER CLAYTON GARRY ST. PHILIPS LIVINGSTON INSINGER SLIDING HILLS ITUNA BON ACCORD LEROY EMERALD ITUNA BON ACCORD LINDE EMERALD SASMAN TOUCHWOOD ELFROS	10 15 17 N/A 1 2 7 9 11 17 18 20 N/A N/A 0 3 4 5 5 6 8 10	233 211 268 52 227 337 151 309 233 308 88 216 114 204 326 202 255 236 197 259 256	14 14 14 14 15 15 15 15 15 15 15 15 15 15 15 15	488A 456 486 487 367 460 429 399 430 372 403A 459 370 402 371A 371 491 371B 369	TORCH RIVER ARBORFIELD MOOSE RANGE NIPAWIN PONASS LAKE BIRCH HILLS FLETT'S SPRINGS LAKE LENORE INVERGORDON GRANT ROSTHERN KINISTINO HUMBOLDT FISH CREEK BAYNE BAYNE BAYNE BUCKLAND BAYNE ST. PETER PRINCE ALBERT	33 40 N/A N/A 5 6 10 12 13 13 16 16 16 17 22 25 26 29 30	29 31 26 30 30 17 24 39 25 23 30 22 23 26 23 22 27 18 31 24
2 10 2 68 2 100 2 6 3 101 3 73 3 102 3 74 3 106 3 75 3 76 4 51 4 78A 4 108 4 79 4 110 4 77A 5 125A 5 124 5 154A 5 155 5 215 5 215 5 123 5 181 5 151 5 122 5 211A 6 160 6 129 6 130 6 1598 6 1596 6 190A 6 156 6 221	HAPPY VALLEY BROKENSHELL ELMSTHORPE CAMBRIA TERRELL STONEHENGE LAKE JOHNSTON WOOD RIVER WHISKA CREEK PINTO CREEK AUVERGNE RENO GRASSY CREEK BONE CREEK ARLINGTON PIAPOT WISE CREEK ARLINGTON CHESTERFIELD KINGSLEY ELCAPO WOLSELEY STANLEY SILVERWOOD LANGENBURG ROCANVILLE	2 4 11 N/A 0 0 0 4 5 N/A 2 5 6 8 8 8 13 0 0 0 0 0 0 1 1 1 1 1 1 1 1 1 1 1 1	162 189 290 32 141 196 257 272 170 183 212 151 209 164 175 183 212 141 126 168 179 218 238 262 206	8 8 8 9 9 9 9 9 9 9 9 9 9 10 10 10 10 10 10 10 10 10 10 10 10 10	257 142 168A 241 245 243 241A 333 245A 301 331 275 273 246 339 277 246A 337 277A 246A 337 277A 246A 307 276B 276	MONET ENTERPRISE RIVERSIDE CALDER GARRY WALLACE CALDER CLAYTON GARRY ST. PHILIPS LIVINGSTON INSINGER SLIDING HILLS ITUNA BON ACCORD LEROY EMERALD ITUNA BON ACCORD LINDE EMERALD SASMAN TOUCHWOOD ELFROS	15 17 N/A 1 2 7 9 11 17 18 20 N/A N/A 0 3 4 5 5 6 8 10	211 268 52 227 337 151 309 233 308 88 216 204 326 202 255 236 197 259 256	14 14 14 15 15 15 15 15 15 15 15 15 15 15 15	456 486 487 367 460 429 399 430 372 403A 459 370 402 371A 371 491 371B 369	ARBORFIELD MOOSE RANGE NIPAWIN PONASS LAKE BIRCH HILLS FLETT'S SPRINGS LAKE LENORE INVERGORDON GRANT ROSTHERN KINISTINO HUMBOLDT FISH CREEK BAYNE BAYNE BUCKLAND BAYNE ST. PETER PRINCE ALBERT	40 N/A N/A 5 6 10 12 13 13 16 16 16 17 22 25 26 29 30	311 266 300 300 177 244 399 255 233 300 222 232 247 188 311 244
2 68 2 100 2 6 3 101 3 73 3 102 3 74 3 106 3 75 3 76 4 51 4 78A 4 110 4 79A 5 125A 5 125A 5 154A 5 155 5 215 5 123 5 181 5 151 5 122 5 211A 6 160 6 129 6 130 6 159B 6 1597 6 190A 6 156 6 221	BROKENSHELL ELMSTHORPE CAMBRIA TERRELL STONEHENGE LAKE JOHNSTON WOOD RIVER WHISKA CREEK PINTO CREEK AUVERGNE RENO GRASSY CREEK BONE CREEK ARLINGTON PIAPOT WISE CREEK ARLINGTON CHESTERFIELD KINGSLEY ELCAPO WOLSELEY STANLEY SILVERWOOD LANGENBURG ROCANVILLE	4 11 N/A 0 0 0 4 5 N/A 2 5 6 8 8 8 13 0 0 0 0 0 1 1 1 1 1 1 1 1 1 1 1 1 1	189 290 32 141 196 257 272 170 183 212 151 209 164 175 183 212 141 126 168 179 218 238 262 206	8 8 9 9 9 9 9 9 9 9 9 10 10 10 10 10 10 10 10 10 10 10 10 10	142 168A 241 245 243 241A 333 245A 301 331 275 273 246 339 277 246A 337 277A 336 248 307 276B 276	ENTERPRISE RIVERSIDE CALDER GARRY WALLACE CALDER CLAYTON GARRY ST. PHILIPS LIVINGSTON INSINGER SILDING HILLS ITUNA BON ACCORD LEROY EMERALD ITUNA BON ACCORD LINDE EMERALD SASMAN TOUCHWOOD ELFROS	17 N/A 1 2 7 9 11 17 18 20 N/A N/A 0 3 4 5 5 6 8 10	268 52 227 337 151 309 233 308 88 216 114 204 326 202 255 236 197 259 256	14 14 14 15 15 15 15 15 15 15 15 15 15 15 15 15	486 487 367 460 429 399 430 372 403A 459 370 402 371A 371 491 371B 369	MOOSE RANGE NIPAWIN PONASS LAKE BIRCH HILLS FLETT'S SPRINGS LAKE LENORE INVERGORDON GRANT ROSTHERN KINISTINO HUMBOLDT FISH CREEK BAYNE BAYNE BAYNE BAYNE BUCKLAND BAYNE ST. PETER PRINCE ALBERT	N/A N/A N/A 5 6 10 12 13 13 16 16 16 22 25 26 29 30	26 30 30 17 24 39 25 23 30 22 23 26 23 22 27 18 31 24
2 6 3 101 3 73 3 102 3 74 3 106 3 75 3 76 4 51 4 78A 4 108 4 79 4 110 4 77A 4 79A 5 125 5 124 5 155 5 125 5 215 5 123 5 181 5 151 5 122 5 211A 5 213 5 183 5 181 6 160 6 129 6 130 6 159B 6 127 6 190A 6 156 6 221	ELMSTHORPE CAMBRIA TERRELL STONEHENGE LAKE JOHNSTON WOOD RIVER WHISKA CREEK PINTO CREEK AUVERGNE RENO GRASSY CREEK BONE CREEK ARLINGTON PIAPOT WISE CREEK ARLINGTON CHESTERFIELD KINGSLEY ELCAPO WOLSELEY STANLEY SILVERWOOD LANGENBURG ROCANVILLE	N/A 0 0 0 4 5 N/A 2 5 6 8 8 13 0 0 0 1 1 6	32 141 196 257 272 170 183 212 151 209 164 175 183 212 141 126 168 179 218 238 262 206	9 9 9 9 9 9 9 9 9 9 10 10 10 10 10 10 10 10 10 10 10 10 10	241 245 243 2414 333 245A 301 331 275 273 246 339 277 246A 337 277A 336 248 307 276B 276	RIVERSIDE CALDER GARRY WALLACE CALDER CLAYTON GARRY ST. PHILIPS LIVINGSTON INSINGER SLIDING HILLS ITUNA BON ACCORD LEROY EMERALD ITUNA BON ACCORD LINDE EMERALD SASMAN TOUCHWOOD ELFROS	1 2 7 9 11 17 18 20 N/A N/A 0 3 4 5 5 6 8 10	227 337 151 309 233 308 88 216 114 204 326 202 255 236 197 259 256	14 15 15 15 15 15 15 15 15 15 15 15 15 15	367 460 429 399 430 372 403A 459 370 402 371A 371 491 371B 369	PONASS LAKE BIRCH HILLS FLETT'S SPRINGS LAKE LENORE INVERGORDON GRANT ROSTHERN KINISTINO HUMBOLDT FISH CREEK BAYNE BAYNE BAYNE BUCKLAND BAYNE ST. PETER PRINCE ALBERT	N/A N/A 5 6 10 12 13 13 16 16 16 22 25 26 29 30	30 30 17 24 39 25 23 30 22 23 26 23 22 27 18 31 24
2 6 3 101 3 73 3 102 3 74 3 106 3 75 3 76 4 51 4 78A 4 108 4 79 4 110 4 77A 4 79A 5 125 5 124 5 155 5 125 5 215 5 123 5 181 5 151 5 122 5 211A 5 213 5 183 5 181 6 160 6 129 6 130 6 159B 6 127 6 190A 6 156 6 221	CAMBRIA TERRELL STONEHENGE LAKE JOHNSTON WOOD RIVER WHISKA CREEK AUVERGNE RENO GRASSY CREEK BONE CREEK ARLINGTON PIAPOT WISE CREEK ARLINGTON CHESTERFIELD KINGSLEY ELCAPO WOLSELEY STANLEY SILVERWOOD LANGENBURG ROCANVILLE	0 0 0 4 5 N/A 2 5 6 8 8 8 13 0 0 0 0 0	32 141 196 257 272 170 183 212 151 209 164 175 183 212 141 126 168 179 218 238 262 206	9 9 9 9 9 9 9 9 9 9 10 10 10 10 10 10 10 10 10 10 10 10 10	241 245 243 2414 333 245A 301 331 275 273 246 339 277 246A 337 277A 336 248 307 276B 276	CALDER GARRY WALLACE CALDER CLAYTON GARRY ST. PHILIPS LIVINGSTON INSINGER SLIDING HILLS ITUNA BON ACCORD LEROY EMERALD ITUNA BON ACCORD LINDE EMERALD SASMAN TOUCHWOOD ELFROS	1 2 7 9 11 17 18 20 N/A N/A 0 3 4 5 5 6 8 10	227 337 151 309 233 308 88 216 114 204 326 202 255 236 197 259 256	15 15 15 15 15 15 15 15 15 15 15 15 15 1	367 460 429 399 430 372 403A 459 370 402 371A 371 491 371B 369	BIRCH HILLS FLETT'S SPRINGS LAKE LENORE INVERGORDON GRANT ROSTHERN KINISTINO HUMBOLDT FISH CREEK BAYNE BAYNE BUCKLAND BAYNE ST. PETER PRINCE ALBERT	N/A 5 6 10 12 13 13 16 16 16 22 25 26 29 30	30 17 24 39 25 23 30 22 23 26 23 22 27 18 31 24
3 73 3 102 3 74 3 106 3 75 3 76 4 51 4 78A 4 108 4 79 4 110 4 77A 5 125A 5 124 5 154A 5 155 5 215 5 215 5 123 5 181 5 122 5 211A 5 213 6 160 6 129 6 130 6 159 6 190A 6 156 6 221	STONEHENGE LAKE JOHNSTON WOOD RIVER WHISKA CREEK PINTO CREEK AUVERGNE RENO GRASSY CREEK BONE CREEK ARLINGTON PIAPOT WISE CREEK ARLINGTON CHESTERFIELD KINGSLEY ELCAPO WOLSELEY STANLEY SILVERWOOD LANGENBURG ROCANVILLE	0 0 0 4 5 N/A 2 5 6 8 8 8 13 0 0 0 0 0	196 257 272 170 183 212 151 209 164 175 183 212 141 126 168 179 218 238 262 206	9 9 9 9 9 9 9 9 10 10 10 10 10 10 10 10 10 10 10 10 10	243 241A 333 245A 301 331 275 273 246 339 277 246A 337 277A 336 248 307 276B 276	WALLACE CALDER CLAYTON GARRY ST. PHILIPS LIVINGSTON INSINGER SLIDING HILLS ITUNA BON ACCORD LEROY EMERALD ITUNA BON ACCORD LINDE EMERALD SASMAN TOUCHWOOD ELFROS	7 9 11 17 18 20 N/A N/A 0 3 4 5 5 6 8 10	151 309 233 308 88 216 114 204 326 202 255 236 197 259 256	15 15 15 15 15 15 15 15 15 15 15	429 399 430 372 403A 459 370 402 371A 371 491 371B 369	FLETT'S SPRINGS LAKE LENORE INVERGORDON GRANT ROSTHERN KINISTINO HUMBOLDT FISH CREEK BAYNE BAYNE BUCKLAND BAYNE ST. PETER PRINCE ALBERT	6 10 12 13 13 16 16 16 17 22 25 26 29 30	24 39 25 23 30 22 23 26 23 22 27 18 31 24
3 102 3 74 3 106 3 75 4 51 4 78A 4 108 4 79 4 110 4 77A 4 79A 5 125A 5 124 5 154A 5 155 5 215 5 123 5 181 5 122 5 211A 6 160 6 129 6 130 6 159 6 190A 6 156 6 221	LAKE JOHNSTON WOOD RIVER WHISKA CREEK PINTO CREEK AUVERGNE RENO GRASSY CREEK BONE CREEK ARLINGTON PIAPOT WISE CREEK ARLINGTON CHESTERFIELD KINGSLEY ELCAPO WOLSELEY STANLEY SILVERWOOD LANGENBURG ROCANVILLE	0 0 4 5 N/A 2 5 6 8 8 8 13 0 0 0 0 0	257 272 170 183 212 151 209 164 175 183 212 141 126 168 179 218 238 262 206	9 9 9 9 9 9 9 10 10 10 10 10 10 10 10 10 10 10 10 10	241A 333 245A 301 331 275 273 246 339 277 246A 337 277A 336 248 307 276B 276	CALDER CLAYTON GARRY ST. PHILIPS LIVINGSTON INSINGER SLIDING HILLS ITUNA BON ACCORD LEROY EMERALD ITUNA BON ACCORD LINDE EMERALD SASMAN TOUCHWOOD ELFROS	9 11 17 18 20 N/A N/A 0 3 4 5 5 6 8 10	309 233 308 88 216 114 204 326 202 255 236 197 259 256	15 15 15 15 15 15 15 15 15 15 15	399 430 372 403A 459 370 402 371A 371 491 371B 369	LAKE LENORE INVERGORDON GRANT ROSTHERN KINISTINO HUMBOLDT FISH CREEK BAYNE BAYNE BUCKLAND BAYNE ST. PETER PRINCE ALBERT	10 12 13 13 16 16 16 17 22 25 26 29 30	39 25 23 30 22 23 26 23 22 27 18 31 24
3 74 3 106 3 75 3 76 4 51 4 78A 4 108 4 79 4 110 4 77A 5 125A 5 124 5 154A 5 155 5 215 5 123 5 181 5 151 5 122 5 211A 6 160 6 129 6 130 6 1598 6 127 6 190A 6 156 6 221	WOOD RIVER WHISKA CREEK PINTO CREEK AUVERGNE RENO GRASSY CREEK BONE CREEK ARLINGTON PIAPOT WISE CREEK ARLINGTON CHESTERFIELD KINGSLEY ELCAPO WOLSELEY STANLEY SILVERWOOD LANGENBURG ROCANVILLE	0 4 5 N/A 2 5 6 8 8 8 13 0 0 0 0	272 170 183 212 151 209 164 175 183 212 141 126 168 179 218 238 262 206	9 9 9 9 9 9 10 10 10 10 10 10 10 10 10 10 10 10 10	333 245A 301 331 275 273 246 339 277 246A 337 277A 336 248 307 276B 276	CLAYTON GARRY ST. PHILIPS LIVINGSTON INSINGER SLIDING HILLS ITUNA BON ACCORD LEROY EMERALD ITUNA BON ACCORD LINDE EMERALD SASMAN TOUCHWOOD ELFROS	11 17 18 20 N/A N/A 0 3 4 5 5 6 8 10	233 308 88 216 114 204 326 202 255 236 197 259 256	15 15 15 15 15 15 15 15 15 15	430 372 403A 459 370 402 371A 371 491 371B 369	INVERGORDON GRANT ROSTHERN KINISTINO HUMBOLDT FISH CREEK BAYNE BAYNE BUCKLAND BAYNE ST. PETER PRINCE ALBERT	12 13 13 16 16 16 17 22 25 26 29 30	25 23 30 22 23 26 23 22 27 18 31 24
3 106 3 75 3 76 4 51 4 78A 4 108 4 79 4 110 4 77A 4 79A 5 125A 5 124 5 155 5 215 5 215 5 123 5 181 5 151 5 122 5 211A 5 213 5 183 5 183 6 160 6 129 6 130 6 129 6 190A 6 156 6 221	WHISKA CREEK PINTO CREEK AUVERGNE RENO GRASSY CREEK BONE CREEK ARLINGTON PIAPOT WISE CREEK ARLINGTON CHESTERFIELD KINGSLEY ELCAPO WOLSELEY STANLEY SILVERWOOD LANGENBURG ROCANVILLE	4 5 N/A 2 5 6 8 8 8 13 0 0 0 0 0	170 183 212 151 209 164 175 183 212 141 126 168 179 218 238 262 206	9 9 9 9 9 10 10 10 10 10 10 10 10 10 10 10	245A 301 331 275 273 246 339 277 246A 337 277A 336 248 307 276B 276	GARRY ST. PHILIPS LIVINGSTON INSINGER SLIDING HILLS ITUNA BON ACCORD LEROY EMERALD ITUNA BON ACCORD LINDE EMERALD SASMAN TOUCHWOOD ELFROS	17 18 20 N/A N/A 0 3 4 5 5 6 8 10	308 88 216 114 204 326 202 255 236 197 259 256	15 15 15 15 15 15 15 15 15 15	372 403A 459 370 402 371A 371 491 371B 369	GRANT ROSTHERN KINISTINO HUMBOLDT FISH CREEK BAYNE BAYNE BAYNE BUCKLAND BAYNE ST. PETER PRINCE ALBERT	13 13 16 16 16 17 22 25 26 29 30	23 30 22 23 26 23 22 27 18 31 24
3 75 3 76 4 51 4 78A 4 108 4 79 4 110 4 77A 4 79A 5 125A 5 124 5 155 5 215 5 123 5 123 5 121 5 122 5 211A 5 213 5 211 6 160 6 129 6 130 6 159B 6 127 6 190A 6 156 6 221	PINTO CREEK AUVERGNE RENO GRASSY CREEK BONE CREEK ARLINGTON PIAPOT WISE CREEK ARLINGTON CHESTERFIELD KINGSLEY ELCAPO WOLSELEY STANLEY SILVERWOOD LANGENBURG ROCANVILLE	5 N/A 2 5 6 8 8 8 13 0 0 0 0 0 1 1 1 6	183 212 151 209 164 175 183 212 141 126 168 179 218 238 262 206	9 9 9 9 10 10 10 10 10 10 10 10 10 10 10	301 331 275 273 246 339 277 246A 337 277A 336 248 307 276B 276	ST. PHILIPS LIVINGSTON INSINGER SLIDING HILLS ITUNA BON ACCORD LERROY EMERALD ITUNA BON ACCORD LINDE EMERALD SASMAN TOUCHWOOD ELFROS	18 20 N/A N/A 0 3 4 5 5 6 8 10	88 216 114 204 326 202 255 236 197 259 256	15 15 15 15 15 15 15 15 15	403A 459 370 402 371A 371 491 371B 369	ROSTHERN KINISTINO HUMBOLDT FISH CREEK BAYNE BAYNE BUCKLAND BAYNE ST. PETER PRINCE ALBERT	13 16 16 16 17 22 25 26 29 30	30 22 23 26 23 22 27 18 31 24
3 76 4 51 4 78A 4 108 4 79 4 110 4 77A 5 125A 5 124 5 155 5 155 5 123 5 181 5 151 5 122 5 211A 5 122 5 211A 6 160 6 129 6 130 6 159B 6 127 6 190A 6 156 6 221	AUVERGNE RENO GRASSY CREEK BONE CREEK ARLINGTON PIAPOT WISE CREEK ARLINGTON CHESTERFIELD KINGSLEY ELCAPO WOLSELEY STANLEY SILVERWOOD LANGENBURG ROCANVILLE	N/A 2 5 6 8 8 8 13 0 0 0 1 1 6	212 151 209 164 175 183 212 141 126 168 179 218 238 262 206	9 9 9 10 10 10 10 10 10 10 10 10 10 10	331 275 273 246 339 277 246A 337 277A 336 248 307 276B 276	LIVINGSTON INSINGER SLIDING HILLS ITUNA BON ACCORD LEROY EMERALD ITUNA BON ACCORD LINDE EMERALD SASMAN TOUCHWOOD ELFROS	20 N/A N/A 0 3 4 5 5 6 8	216 114 204 326 202 255 236 197 259 256	15 15 15 15 15 15 15 15	459 370 402 371A 371 491 371B 369	KINISTINO HUMBOLDT FISH CREEK BAYNE BAYNE BUCKLAND BAYNE ST. PETER PRINCE ALBERT	16 16 16 17 22 25 26 29 30	22 23 26 23 22 27 18 31 24
4 51 4 78A 4 108 4 79 4 110 4 77A 5 125A 5 124 5 155 5 215 5 123 5 181 5 151 5 122 5 211A 5 122 5 211A 5 122 6 160 6 129 6 130 6 159 6 127 6 190A 6 156 6 221	RENO GRASSY CREEK BONE CREEK ARLINGTON PIAPOT WISE CREEK ARLINGTON CHESTERFIELD KINGSLEY ELCAPO WOLSELEY STANLEY SILVERWOOD LANGENBURG ROCANVILLE	2 5 6 8 8 8 13 0 0 0 0 0 0	151 209 164 175 183 212 141 126 168 179 218 238 262 206	9 9 10 10 10 10 10 10 10 10 10 10 10 10	275 273 246 339 277 246A 337 277A 336 248 307 276B 276	INSINGER SLIDING HILLS ITUNA BON ACCORD LEROY EMERALD ITUNA BON ACCORD LINDE EMERALD SASMAN TOUCHWOOD ELFROS	N/A N/A 0 3 4 5 5 6 8	114 204 326 202 255 236 197 259 256	15 15 15 15 15 15 15	370 402 371A 371 491 371B 369	HUMBOLDT FISH CREEK BAYNE BAYNE BUCKLAND BAYNE ST. PETER PRINCE ALBERT	16 16 17 22 25 26 29 30	23 26 23 22 27 18 31 24
4 78A 4 108 4 79 4 110 77A 5 125A 5 124 5 154A 5 155 5 215 5 123 5 181 5 151 5 122 5 211A 6 160 6 129 6 130 6 159B 6 157 6 190A 6 156 6 221	GRASSY CREEK BONE CREEK ARLINGTON PIAPOT WISE CREEK ARLINGTON CHESTERFIELD KINGSLEY ELCAPO WOLSELEY STANLEY SILVERWOOD LANGENBURG ROCANVILLE	5 6 8 8 8 13 0 0 0 0 0 0 0 1 1 1 6	209 164 175 183 212 141 126 168 179 218 238 262 206	9 10 10 10 10 10 10 10 10 10 10	273 246 339 277 246A 337 277A 336 248 307 276B	SLIDING HILLS ITUNA BON ACCORD LEROY EMERALD ITUNA BON ACCORD LINDE EMERALD SASMAN TOUCHWOOD ELFROS	N/A 0 3 4 5 5 6 8	204 326 202 255 236 197 259 256	15 15 15 15 15 15	402 371A 371 491 371B 369	FISH CREEK BAYNE BAYNE BUCKLAND BAYNE ST. PETER PRINCE ALBERT	16 17 22 25 26 29 30	26 23 22 27 18 31 24
4 108 4 79 4 110 4 77A 5 125A 5 124 5 155 5 215 5 123 5 181 5 151 5 122 5 211A 5 213 5 183 5 183 5 183 6 160 6 129 6 130 6 159 6 159 6 190 6 156 6 221	BONE CREEK ARLINGTON PIAPOT WISE CREEK ARLINGTON CHESTERFIELD KINGSLEY ELCAPO WOLSELEY STANLEY SILVERWOOD LANGENBURG ROCANVILLE	6 8 8 8 13 0 0 0 0 0 0 0 1 1 6	164 175 183 212 141 126 168 179 218 238 262 206	10 10 10 10 10 10 10 10 10 10 10	246 339 277 246A 337 277A 336 248 307 276B 276	ITUNA BON ACCORD LEROY EMERALD ITUNA BON ACCORD LINDE EMERALD SASMAN TOUCHWOOD ELFROS	0 3 4 5 5 6 8 10	326 202 255 236 197 259 256	15 15 15 15 15 15	371A 371 491 371B 369	BAYNE BAYNE BUCKLAND BAYNE ST. PETER PRINCE ALBERT	17 22 25 26 29 30	23 22 27 18 31 24
4 79 4 110 4 77A 4 79A 5 125A 5 124 5 155 5 215 5 123 5 181 5 151 5 122 5 211A 5 213 5 183 5 183 6 160 6 129 6 130 6 1598 6 127 6 190A 6 156 6 221	ARLINGTON PIAPOT WISE CREEK ARLINGTON CHESTERFIELD KINGSLEY ELCAPO WOLSELEY STANLEY SILVERWOOD LANGENBURG ROCANVILLE	8 8 8 13 0 0 0 0 0 0 1 1 6	175 183 212 141 126 168 179 218 238 262 206	10 10 10 10 10 10 10 10 10 10	339 277 246A 337 277A 336 248 307 276B 276	LEROY EMERALD ITUNA BON ACCORD LINDE EMERALD SASMAN TOUCHWOOD ELFROS	3 4 5 5 6 8 10	202 255 236 197 259 256	15 15 15 15 15	371 491 371B 369	BAYNE BUCKLAND BAYNE ST. PETER PRINCE ALBERT	22 25 26 29 30	22 27 18 31 24
4 110 4 77A 4 79A 5 125A 5 124 5 155 5 215 5 215 5 123 5 181 5 151 5 221 5 211A 5 213 5 183 5 183 5 183 6 160 6 129 6 130 6 129 6 190A 6 156 6 221	PIAPOT WISE CREEK ARLINGTON CHESTERFIELD KINGSLEY ELCAPO WOLSELEY STANLEY SILVERWOOD LANGENBURG ROCANVILLE	8 8 13 0 0 0 0 0 0 1 1 1 6	183 212 141 126 168 179 218 238 262 206	10 10 10 10 10 10 10 10 10	277 246A 337 277A 336 248 307 276B 276	EMERALD ITUNA BON ACCORD LINDE EMERALD SASMAN TOUCHWOOD ELFROS	4 5 5 6 8 10	255 236 197 259 256	15 15 15 15	491 371B 369	BUCKLAND BAYNE ST. PETER PRINCE ALBERT	25 26 29 30	27 18 31 24
4 77A 4 79A 5 125A 5 124 5 154A 5 155 5 123 5 181 5 151 5 122 5 211A 5 213 5 183 5 211 6 160 6 129 6 130 6 129 6 130 6 159B 6 127 6 190A 6 156 6 221	WISE CREEK ARLINGTON CHESTERFIELD KINGSLEY ELCAPO WOLSELEY STANLEY SILVERWOOD LANGENBURG ROCANVILLE	8 13 0 0 0 0 0 0 0 1 1 6	212 141 126 168 179 218 238 262 206	10 10 10 10 10 10 10 10	246A 337 277A 336 248 307 276B 276	ITUNA BON ACCORD LINDE EMERALD SASMAN TOUCHWOOD ELFROS	5 5 6 8 10	236 197 259 256	15 15 15	371B 369	BAYNE ST. PETER PRINCE ALBERT	26 29 30	18 31 24
4 79A 5 125A 5 124 5 154A 5 155 5 215 5 123 5 181 5 151 5 122 5 211A 5 183 5 213 6 160 6 129 6 130 6 159B 6 127 6 190A 6 156 6 221	ARLINGTON CHESTERFIELD KINGSLEY ELCAPO WOLSELEY STANLEY SILVERWOOD LANGENBURG ROCANVILLE	13 0 0 0 0 0 0 0 1 1 6	141 126 168 179 218 238 262 206	10 10 10 10 10 10 10	337 277A 336 248 307 276B 276	LINDE EMERALD SASMAN TOUCHWOOD ELFROS	5 6 8 10	197 259 256	15 15	369	ST. PETER PRINCE ALBERT	29 30	31 24
5 125A 5 124 5 154A 5 155 5 215 5 123 5 181 5 122 5 211A 5 213 5 183 5 211 6 160 6 129 6 130 6 129 6 1598 6 127 6 190A 6 1966 6 221	CHESTERFIELD KINGSLEY ELCAPO WOLSELEY STANLEY SILVERWOOD LANGENBURG ROCANVILLE	0 0 0 0 0 0 1 1	126 168 179 218 238 262 206	10 10 10 10 10 10	277A 336 248 307 276B 276	EMERALD SASMAN TOUCHWOOD ELFROS	6 8 10	259 256	15		PRINCE ALBERT	30	24
5 124 5 154A 5 155 5 215 5 123 5 181 5 122 5 211A 5 213 5 183 5 183 5 160 6 129 6 130 6 129 6 130 6 159 6 127 6 190A 6 156 6 221	KINGSLEY ELCAPO WOLSELEY STANLEY SILVERWOOD LANGENBURG ROCANVILLE	0 0 0 0 0 1 1 6	168 179 218 238 262 206	10 10 10 10 10 10	336 248 307 276B 276	SASMAN TOUCHWOOD ELFROS	8 10	256		4017			
5 154A 5 155 5 215 5 123 5 181 5 151 5 122 5 211A 5 213 5 211 6 160 6 129 6 130 6 159B 6 127 190A 6 156 6 221	ELCAPO WOLSELEY STANLEY SILVERWOOD LANGENBURG ROCANVILLE	0 0 0 0 1 1 6	179 218 238 262 206	10 10 10 10 10	248 307 276B 276	TOUCHWOOD ELFROS	10		15	463	DUCK LAKE	00	
5 155 5 215 5 123 5 181 5 151 5 122 5 211A 5 213 5 183 5 211 6 160 6 129 6 130 6 159B 6 127 6 190A 6 156 6 221	WOLSELEY STANLEY SILVERWOOD LANGENBURG ROCANVILLE	0 0 0 1 1 6	218 238 262 206	10 10 10 10	307 276B 276	ELFROS		176	15	520	PADDOCKWOOD	N/A	15
5 215 5 123 5 181 5 151 5 122 211A 5 211 5 213 5 183 5 211 6 160 6 129 6 130 6 159B 6 127 6 190A 6 156 6 221	STANLEY SILVERWOOD LANGENBURG ROCANVILLE	0 0 1 1 6	238 262 206	10 10 10	276B 276			271	15	521	LAKELAND	N/A	15
5 123 5 181 5 151 5 122 5 211A 5 213 5 213 5 183 5 211 6 160 6 129 6 130 6 159B 6 127 6 190A 6 156 6 221	SILVERWOOD LANGENBURG ROCANVILLE	0 1 1 6	262 206	10 10	276		14	331	15	461	PRINCE ALBERT	N/A	19
5 181 5 151 5 122 5 2114 5 213 5 183 5 211 6 160 6 129 6 130 6 1598 6 127 6 190A 6 156 6 221	LANGENBURG ROCANVILLE	1	206			FOAM LAKE	N/A	37	15	403	ROSTHERN	N/A	22
5 122 5 211A 5 213 5 183 5 211 6 160 6 129 6 130 6 159B 6 127 6 190A 6 156 6 221		6	209	10	279A	MOUNT HOPE	N/A	59	15	400	THREE LAKES	N/A	30
5 211A 5 213 5 183 5 211 6 160 6 129 6 130 6 159B 6 127 6 190A 6 156 6 221	MARTIN			10	247	KELLROSS	N/A	169	16	466	MEETING LAKE	4	16
5 213 5 183 5 211 6 160 6 129 6 130 6 159B 6 127 6 190A 6 156 6 221			246	10	279	MOUNT HOPE	N/A	202	16	467	ROUND HILL	6	15
5 183 5 211 6 160 6 129 6 130 6 159B 6 127 6 190A 6 156 6 221	CHURCHBRIDGE	14	257	10	276A	FOAM LAKE	N/A	390	16	467A	ROUND HILL	7	22
5 211 6 160 6 129 6 130 6 159B 6 127 6 190A 6 156 6 221	SALTCOATS	19	213	11	251	BIG ARM	0	237	16	493	SHELLBROOK	7	29
6 160 6 129 6 130 6 159B 6 127 6 190A 6 156 6 221	FERTILE BELT	N/A	276	11	282	McCRANEY	0	304	16	437	NORTH BATTLEFORD	10	23
6 129 6 130 6 159B 6 127 6 190A 6 156 6 221	CHURCHBRIDGE	N/A	362	11	310	USBORNE	3	193	16	436	DOUGLAS	11	21
6 130 6 159B 6 127 6 190A 6 156 6 221	PENSE	0	188	11	284	RUDY	11	205	16	435	REDBERRY	11	33
6 159B 6 127 6 190A 6 156 6 221	BRATT'S LAKE	0	239	11	344	CORMAN PARK	29	250	16	497	MEDSTEAD	N/A	17
6 127 6 190A 6 156 6 221	REDBURN	0	248	11	314	DUNDURN	N/A	257	16	437A	NORTH BATTLEFORD	N/A	19
6 190A 6 156 6 221	SHERWOOD	1	164	12	346	PERDUE	0	281	16	406	MAYFIELD	N/A	24
6 156 6 221	FRANCIS DUFFERIN	1 2	208 136	12 12	285 287	FERTILE VALLEY ST. ANDREWS	0 1	345 168	17 17	498 499	PARKDALE MERVIN	4 4	11 12
6 221	INDIAN HEAD	2	203	12	285A	FERTILE VALLEY	1	319	17	501A	FRENCHMAN BUTTE	5	16
	SARNIA	2	208	12	347	BIGGAR	2	343	17	468	MEOTA	14	11
- 1007		3	208	12	316	HARRIS	4	193	17	502	BRITANNIA	15	11
6 186	ABERNETHY	3	221	12	345	VANSCOY	4	317	17	471	ELDON	16	18
6 220B		5	236	12	378	ROSEMOUNT	16	283	17	588	MEADOW LAKE	23	25
6 216	TULLYMET	8	150	12	376	EAGLE CREEK	22	332	17	501	FRENCHMAN BUTTE	26	16
6 217	LIPTON	9	286	12	286	MILDEN	24	254	17	561	LOON LAKE	29	18
6 216A	TULLYMET	13	190	12	377	GLENSIDE	26	313	17	472	WILTON	N/A	8
6 219A	LONGLAKETON	N/A	54	12	317A	MARRIOTT	N/A	264	17	470	PAYNTON	N/A	6
6 190	DUFFERIN	N/A	141	12	288	PLEASANT VALLEY	N/A	302					
6 219B		N/A	146	12	317	MARRIOTT	N/A	410					
6 220A		N/A	153	13	350	MARIPOSA	5	215					
6 190B		N/A	158	13	410	ROUND VALLEY	7	207					
6 190C		N/A	188	13	321	PRAIRIE DALE	9	320					
6 219	LONGLAKETON	N/A	194	13	409A	BUFFALO	10	225					
7 136	COULEE	0	150	13	292	MILTON	13	270					
7 132A		0	195	13	292A	MILTON	17 20	255					
7 162 7 162A	CARON	0	234	13	442	MANITOU LAKE	20	179					
7 162A 7 223		3	201	13	409	BUFFALO	29 48	273					
7 223 7 191	HURON MARQUIS	4 4	234 241	13 13	382 290	EYE HILL KINDERSLEY	48 N/A	294 121					
7 191	MARQUIS EYEBROW	6	241	13	290 440	HILLSDALE	N/A N/A	136					
7 193	HILLSBOROUGH	6 15	250	13	320	OAKDALE	N/A N/A	149					
7 165	INFESPOROGGE	N/A	188	13	320A	OAKDALE	N/A	203					
7 161	MORSE		197	13	351	PROGRESS	N/A	289					
101	MORSE MOOSE JAW	N/A	.07		551			200					
	MORSE MOOSE JAW	N/A											
		N/A											

### **Cumulative Rainfall**

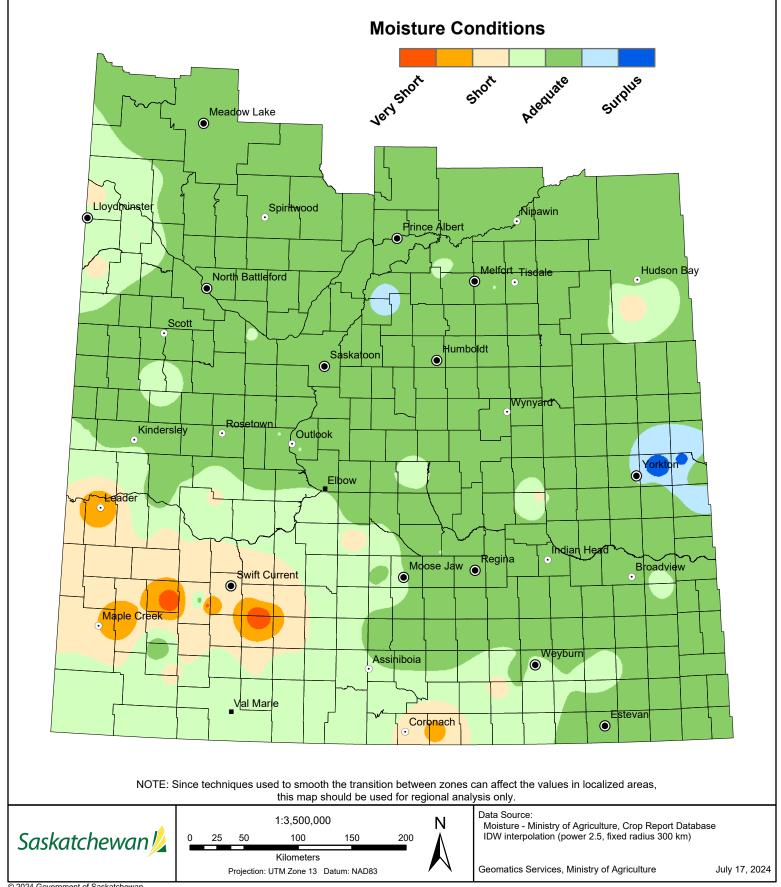
from April 1 to July 15, 2024



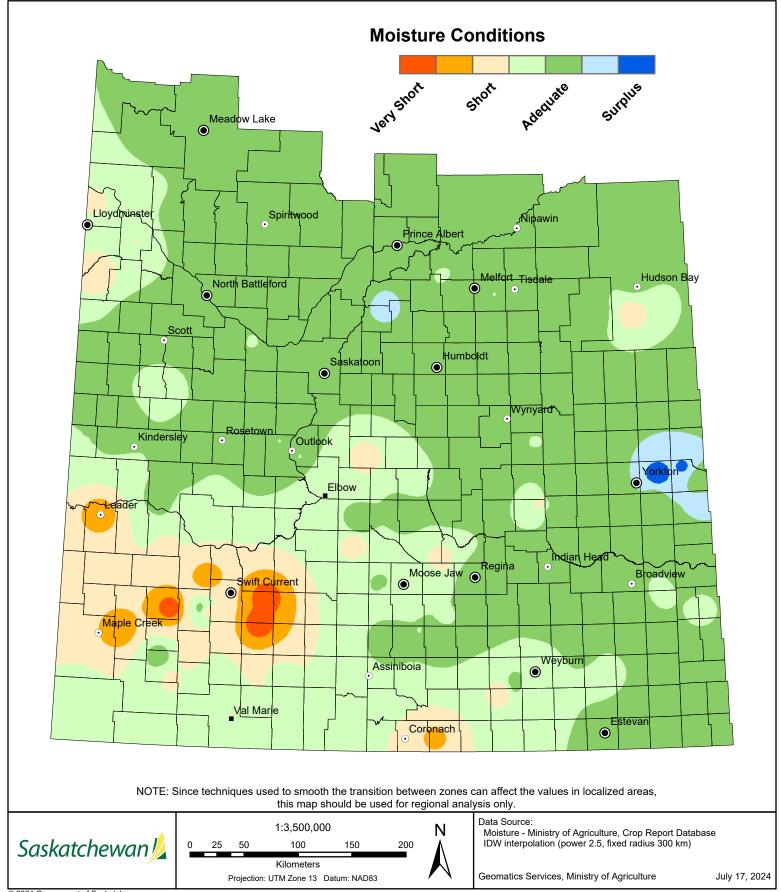
# **Cropland Topsoil Moisture Conditions**



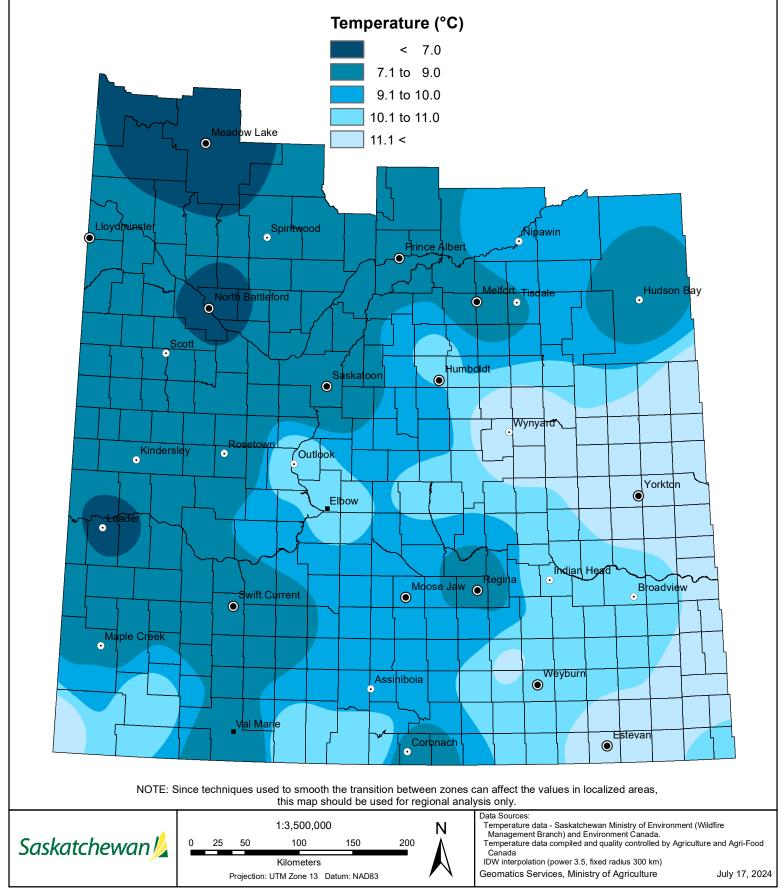
## Hay Topsoil Moisture Conditions



## Pasture Topsoil Moisture Conditions



# Minimum Temperature



## Maximum Temperature

