## Crop Report

### For the Period May 4 to May 10, 2020

Published by the Ministry of Agriculture ISSN 0701 7085 Report number 02, May 13, 2020

More farmers have been able to get out into the field this week. Seeding is up from nine per cent last week to 38 per cent this week. This is well ahead of the five-year average (2016-2020) of 22 per cent. Crops that have been seeded so far are slow to emerge due to cool temperatures and little soil moisture.

The southwest region is leading the province, with 56 per cent of the crop seeded. Forty-four per cent of crops are seeded in the southeast, 35 per cent in the west-central, 34 per cent in the northwest, 24 per cent in the east-central and 22 per cent in the northeast region.

The southwest saw good amounts of precipitation over the past week that will hopefully improve germination conditions. The Admiral area recorded the most rain and snow precipitation at 25 mm followed by the Shaunavon and Rockglen areas which both reported receiving 20 mm. Little to no precipitation was reported in the other regions of the province.

Moisture conditions saw a slight drop between this week and the previous week. Cropland topsoil moisture is rated as zero per cent surplus, 31 per cent adequate, 45 per cent short and 23 per cent very short. Hay and pasture land topsoil moisture is rated as zero per cent surplus, 22 per cent adequate, 45 per cent short and 32 per cent very short.

Dry conditions are raising concerns about fires in both cropland and pastures, several rural municipalities across the province have issued fire bans and producers are reminded to be extremely careful when operating machinery and equipment that have the potential to spark or get very hot.

Producers continue working in their fields seeding, harrowing, rock picking and rolling. Very little weed emergence has allowed farmers to postpone spraying for the time being. Some producers have postponed further seeding as they wait for rain.

For further information, contact Matthew Struthers, AAg, Crops Extension Specialist, Regional Services Branch, Toll Free: 1-866-457-2377 or 306-694-3714, Email: cropreport@gov.sk.ca. Also available on the Ministry of Agriculture website at saskatchewan.ca/crop-report.

#### One year ago

Rain had delayed producers across the province and seeding progress was only at 18 per cent. The southwest region led the province with 39 per cent of the crop seeded. Rainfall was reported throughout the province with Prince Albert receiving 28 mm

Follow the 2021 Crop Report on Twitter @SKAgriculture

| Seeding Progress in Sask<br>Per cent seeded<br>Historical all Crops |    |  |  |  |  |  |  |  |
|---|----|--|--|--|--|--|--|--|
| May 10, 2021  | 38 |  |  |  |  |  |  |  |
| May 11, 2020  | 18 |  |  |  |  |  |  |  |
| May 13, 2019  | 38 |  |  |  |  |  |  |  |
| May 7, 2018   | 9  |  |  |  |  |  |  |  |
| May 8, 2017   | 11 |  |  |  |  |  |  |  |
| May 9, 2016   | 35 |  |  |  |  |  |  |  |
| 5 year avg.<br>(2016-2020)  | 22 |  |  |  |  |  |  |  |
| 10 year avg.<br>(2011-2020)   | 16 |  |  |  |  |  |  |  |







#### Southeastern Saskatchewan:

- Crop District 1 Carnduff, Estevan, Redvers, Moosomin and Kipling areas
- Crop District 2 Weyburn, Milestone, Moose Jaw, Regina and Qu'Appelle areas
- Crop District 3ASE Radville, Minton and Lake Alma areas

More producers in the region have gotten into their fields and started seeding this week. 44 per cent of the crop is now seeded, well above the five-year average (2016-2020) of 28 per cent. The main crops being seeded are lentils, peas, barley and durum. Producers are hoping for some rain to alleviate the dry conditions and help with crop establishment.

| Crop District  | Per cent seeded<br>(May 10, 2021) |  |  |  |  |  |
|----------------|-----------------------------------|--|--|--|--|--|
| 1A             | 33                                |  |  |  |  |  |
| 1B             | 37                                |  |  |  |  |  |
| 2A             | 63                                |  |  |  |  |  |
| 2B             | 39                                |  |  |  |  |  |
| 3ASE           | 75                                |  |  |  |  |  |
| Region average | 44                                |  |  |  |  |  |

No precipitation was reported for the region over the past week, increasing the level of concern producers have around the current extreme dry conditions. Livestock water supply shortages for the region are rated as 30 per cent severe, 46 per cent moderate and 24 per cent anticipated. Rain is needed to increase dugout volume and improve water quality.

Pastures are still slow to green up and producers worry that the winter feed supplies will run out before pastures are able to support cattle. Cropland moisture conditions diminished slightly over the past week with zero percent rated at surplus, 21 percent adequate, 56 per cent short and 23 per cent very short. The same trend was observed with hay and pasture land with zero per cent surplus, six per cent adequate, 48 per cent short and 46 per cent very short.

While most producers are busy in the fields seeding, others have decided to hold off until some rainfall is received. Other field activities include harrowing, rock picking and some minor herbicide applications are underway.

#### Southwestern Saskatchewan:

- Crop District 3ASW Coronach, Assiniboia and Ogema areas
- Crop District 3AN Gravelbourg, Mossbank, Mortlach and Central Butte areas
- Crop District 3B Kyle, Swift Current, Shaunavon and Ponteix areas
- Crop District 4 Consul, Maple Creek and Leader areas

Producers in the region have made great progress this past week with 56 per cent of the crop now seeded, this is significantly higher than the five-year average (2016-2020) of 29 per cent. Most producers are out in the field and the scattered rain showers in the region over the past week will help with germination.

| Crop District  | Per cent Seeded<br>(May 10, 2021) |  |  |  |  |  |  |
|----------------|-----------------------------------|--|--|--|--|--|--|
| 3ASW           | 58                                |  |  |  |  |  |  |
| 3AN            | 49                                |  |  |  |  |  |  |
| 3BS            | 49                                |  |  |  |  |  |  |
| 3BN            | 56                                |  |  |  |  |  |  |
| 4A             | 49                                |  |  |  |  |  |  |
| 4B             | 72                                |  |  |  |  |  |  |
| Region average | 56                                |  |  |  |  |  |  |

Most of the southwest region received some good Region average 56 scattered precipitation this week. The most was received in the Admiral area with 25 mm. The Rockglen area received 21 mm, the Shaunavon area received 20 mm and Maple Creek received 16 mm.

Most producers have indicated that livestock water supplies are experiencing moderate shortages and more severe shortages are anticipated without further rainfall. Cropland topsoil moisture is rated as zero per cent surplus, 40 per cent adequate, 40 per cent short and 20 per cent very short. Hay and pasture top soil moisture is not fairing any better with zero per cent surplus, 27 per cent adequate, 56 per cent short and 17 per cent very short.

Producers are busy seeding, fencing, branding and getting cattle ready for pasture.

#### **East-Central Saskatchewan:**

- Crop District 5 Melville, Yorkton, Cupar, Kamsack, Foam Lake, Preeceville and Kelvington areas
- Crop District 6A Lumsden, Craik, Watrous and Clavet areas

Seeding is well under way with in the region with 24 per cent of the 2021 crop now seeded, well above of the five-year average (2016-2020) of seven per cent. Mostly cereals have been planted along with lentils and field peas; some producers have postponed seeding canola until some rainfall is received.

| Crop District  | Per cent Seeded<br>(May 10, 2021) |
|----------------|-----------------------------------|
| 5A             | 20                                |
| 5B             | 15                                |
| 6A             | 35                                |
| Region average | 24                                |

There was no rainfall reported in the region this week. The lack of moisture has caused some producers to seed deeper to allow the seed adequate moisture to germinate. Livestock water supply shortages for the region have been rated as slightly severe with more shortages anticipated if dry conditions continue.

With no rainfall over the week, topsoil moisture levels have dropped slightly. Cropland topsoil moisture fell and was rated as zero percent surplus, 22 per cent adequate, 45 per cent short and 33 per cent very short. Hay and pasture land moisture also fell with a rating of zero per cent surplus, 15 per cent adequate, 38 percent short and 47 per cent very short. Soils are drying out fast and rainfall is desperately needed for germination and further plant establishment.

Producers are busy harrowing, applying fertilizer, fixing fences, calving and rock picking.

#### **West-Central Saskatchewan:**

- Crop District 6B Hanley, Outlook, Loreburn, Saskatoon and Arelee areas
- Crop District 7A Rosetown, Kindersley, Eston and Major areas
- Crop District 7B Kerrobert, Macklin, Wilkie and Biggar areas

Seeding progress saw further progress this week with 35 per cent of the crop now seeded, well above of the five-year average (2016-2020) of 11 per cent. Mainly field peas, lentils, wheat and barley have been seeded so far with a portion of producers

| Crop District  | Per cent Seeded<br>(May 10, 2021) |
|----------------|-----------------------------------|
| 6B             | 29                                |
| 7A             | 40                                |
| 7B             | 36                                |
| Region average | 35                                |

holding off on seeding canola until some rainfall is received.

The weather has been cool and windy throughout the week and very little precipitation was reported. The Kindersley area received one mm of rain while no other area reported precipitation. Fire bans have been declared in several rural municipalities of the region and producers are reminded to remain vigilant to power line locations and sparking machinery. Livestock water supply shortages are largely moderate with worsening shortages anticipated if the current dry trend continues.

Cropland topsoil moisture is rated as 13 per cent adequate, 57 per cent short and 30 per cent very short. Hay and pasture topsoil moisture is rated as nine per cent adequate, 50 per cent short and 40 per cent very short.

Along with seeding, producers are harrowing, rock picking and rolling fields.

#### Northeastern Saskatchewan:

- Crop District 8 Hudson Bay, Tisdale, Melfort, Carrot River, Humboldt, Kinistino, Cudworth and Aberdeen areas
- Crop District 9AE Prince Albert, Choiceland and Paddockwood areas

Seeding is well under way in the region with 22 per cent of the crop now seeded, which is ahead of the five-year average (2016-2020) of seven per cent.

Some producers are close to finishing up seeding while others are just beginning. Like other regions, mostly peas, lentils and cereals have been seeded with a hesitation to seed canola until some rainfall is received.

| Crop District  | Per cent Seeded<br>(May 10, 2021) |  |  |  |  |  |
|----------------|-----------------------------------|--|--|--|--|--|
| 8A             | 13                                |  |  |  |  |  |
| 8B             | 29                                |  |  |  |  |  |
| 9AE            | 23                                |  |  |  |  |  |
| Region average | 22                                |  |  |  |  |  |

There was no rain or snow reported for the region this week, causing further deterioration of the soil moisture conditions. Livestock water supplies were rated as being in moderate shortage with severe shortages anticipated if the current dry trend continues.

Pastures have started to green up slowly in the region and cattle producers hope to have cattle out grazing soon. Topsoil moisture conditions this week are rated as two per cent surplus, 65 per cent adequate, 28 per cent short and five per cent very short. Hay land and pasture levels were rated as one per cent surplus, 57 per cent adequate, 35 per cent short and seven per cent very short.

Very little weed emergence has postponed spraying but producers are busy harrowing, spreading fertilizer, calving, branding and fencing.

#### Northwestern Saskatchewan:

- Crop District 9AW Shellbrook, North Battleford, Big River and Hafford areas
- Crop District 9B Meadow Lake, Turtleford, Pierceland, Maidstone and Lloydminster areas

Seeding progress saw further progress this week with 34 per cent of the 2021 crop now in the ground, well above the five-year average (2016-2020) of 10 per cent for this time of year. Low soil temperatures have only allowed for field peas, wheat and barley

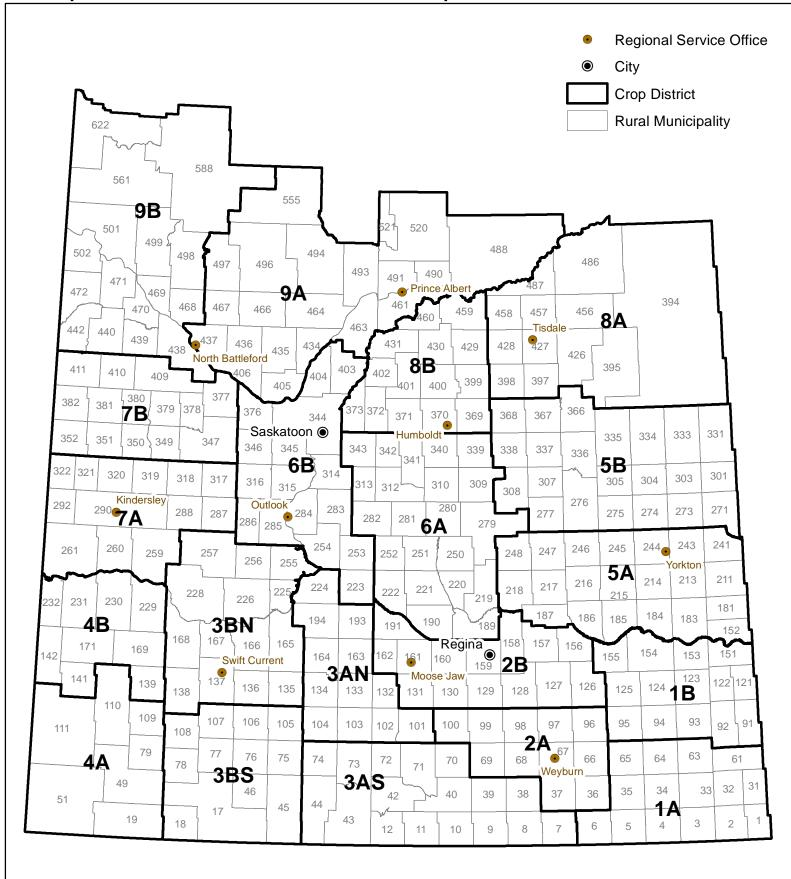
| Crop District  | Per cent Seeded<br>(May 10, 2021) |
|----------------|-----------------------------------|
| 9AW            | 28                                |
| 9B             | 41                                |
| Region average | 34                                |

to be sown. Producers are preparing to seed canola once the temperatures rise to acceptable levels.

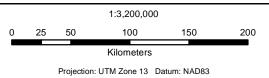
No precipitation was received in the region throughout the week. Livestock water supply shortage was rated as slightly moderate with worse shortages and quality anticipated without future rainfall. Fire risk in parts of the region is very high and considerations are being made to lessen risk around seeding operations.

Pastures are very slow to green up and producers are worried about on-farm feed supplies running low before being able to move cattle to pasture. Cropland topsoil moisture conditions are rated as zero per cent surplus, 49 per cent adequate, 35 per cent short and 16 per cent very short. Hay and pasture land topsoil moisture was rated as zero per cent surplus, 38 per cent adequate, 35 per cent short and 27 per cent very short.

### Crop Districts and Rural Municipalities in Saskatchewan







Crop Dietri

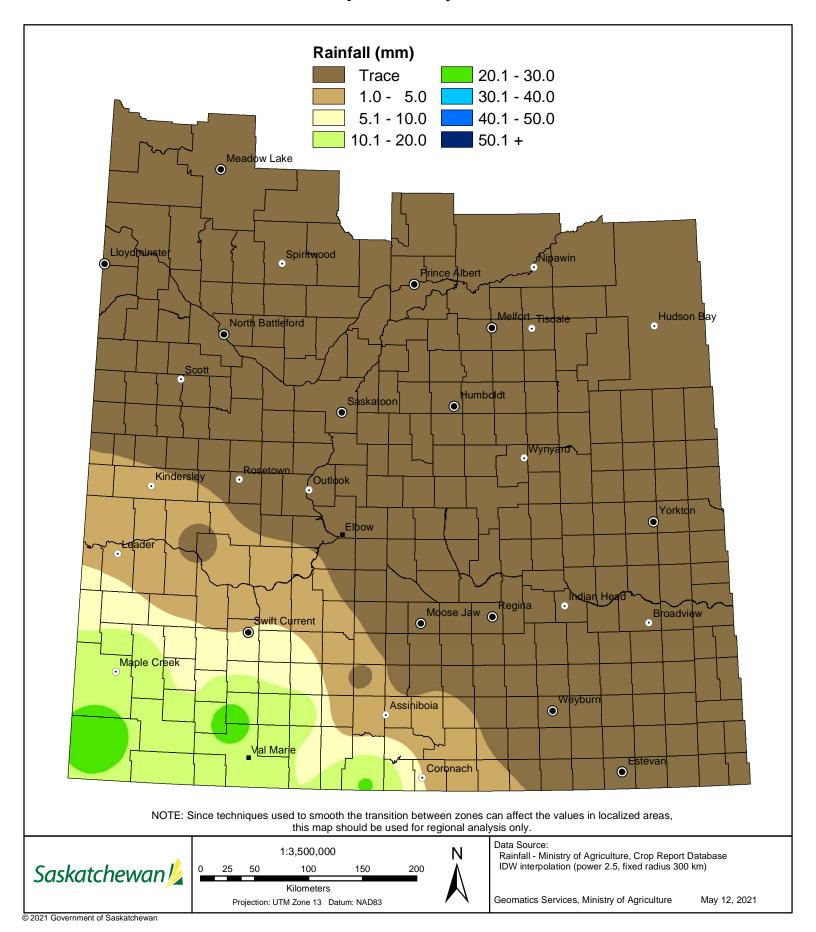
Ν

Crop Districts - Saskatchewan Ministry of Agriculture

Geomatics Services, Ministry of Agriculture October 30, 2020

### Weekly Rainfall

from May 4 to May 10, 2021



|               |             | y Rainfa                |              |                | (in millim    |                |                         | 1 inch = 1   | 25 mm          |               | for          | the period from M           | lay 4 to 1   | 10, 202        |
|---------------|-------------|-------------------------|--------------|----------------|---------------|----------------|-------------------------|--------------|----------------|---------------|--------------|-----------------------------|--------------|----------------|
| Crop<br>Dist. | R.M.<br>No. | Name                    | Past<br>Week | Since<br>1-Apr | Crop<br>Dist. | R.M.<br>No.    | Name                    | Past<br>Week | Since<br>1-Apr | Crop<br>Dist. | R.M.<br>No.  | Name                        | Past<br>Week | Since<br>1-Apr |
| 1A            | 2           | Mount Pleasant          | NIL          | 32             | 4A            | 51             | Reno                    | 24           | 34.4           | 7A            | 287          | St. Andrews                 | N/A          | 6              |
|               | 3           | Enniskillen             | N/A          | 37             |               | 79 A           | Arlington               | 19           | 31             |               | 288          | Pleasant Valley             | N/A          | 18             |
|               | 32          | Reciprocity             | NIL          | 21             | -             | 79 B           | Arlington               | NIL          | 13.1           |               | 290          | Kindersley                  | N/A          | NIL            |
|               | 34<br>61    | Browning<br>Antler      | N/A<br>N/A   | N/A<br>14      | 1             | 109<br>110     | Carmichael<br>Piapot    | 8<br>16      | 18.6<br>16     |               | 292<br>317   | Milton<br>Marriott          | N/A<br>NIL   | 8              |
|               | 64          | Brock                   | NIL          | 14             | 4B            | 139            | Gull Lake               | 6            | 6              |               | 320 A        |                             | 1            | 1              |
|               | 65          | Tecumseh                | N/A          | 16             | 1 75          | 229            | Miry Creek              | 2            | 5.3            |               | 320 B        | Oakdale                     | N/A          | 2              |
| 1B            | 95          | Golden West             | NIL          | N/A            | 1             | 231            | Happyland               | N/A          | 13             |               | 321          | Prairiedale                 | N/A          | 17             |
|               | 122         | Martin                  | trace        | 22             | 5A            | 181            | Langenburg              | NIL          | 11             | 7B            | 347          | Biggar                      | NIL          | NIL            |
|               | 123         | Silverwood              | N/A          | 29             | 1             | 183            | Fertile Belt            | NIL          | 25             |               | 350          | Mariposa                    | NIL          | 2              |
|               | 124         | Kingsley                | NIL          | 32             |               | 211            | Churchbridge            | NIL          | 18             |               | 351          | Progress                    | N/A          | 3              |
|               | 125 A       | Chester                 | NIL          | 47             |               | 213            | Saltcoats               | N/A          | NIL            |               | 377          | Glenside                    | NIL          | 1              |
|               | 125 B       | Chester                 | NIL          | 39             |               | 217            | Lipton                  | NIL          | 23             |               | 378          | Rosemount                   | N/A          | NIL            |
|               | 151         | Rocanville              | NIL          | 28             |               | 241            | Calder                  | N/A          | NIL            |               | 382          | Eye Hill                    | NIL          | trace          |
|               |             | Elcapo                  | NIL          | 50             |               | 243            | Wallace                 | NIL          | 16             |               | 409 A        | Buffalo                     | N/A          | NIL            |
|               |             | Elcapo                  | NIL          | trace          |               | 245 A          | Garry                   | N/A          | 36             |               | 409 B        | Buffalo                     | NIL          | 1              |
| 0.4           | 155         | Wolseley                | N/A          | 62.5           |               | 245 B          | Garry                   | NIL          | 30             | 0.4           | 410          | Round Valley                | N/A          | NIL            |
| 2A            | 67          | Weyburn                 | NIL          | 20             | 1             | 246 A<br>246 B | Ituna Bon Accord        | NIL          | 10             | 8A            | 394          | Hudson Bay                  | NIL          | 24             |
|               | 68<br>96    | Brokenshell<br>Fillmore | NIL<br>N/A   | 29<br>N/A      | 1             | 240 B          | Kellross                | NIL<br>NIL   | 42.2<br>40.1   |               | 395<br>397   | Porcupine<br>Barrier Valley | N/A<br>NIL   | 29.8           |
|               | 97          | Wellington              | NIL          | 35.5           | 1             | 247            | Touchwood               | NIL          | 3              |               | 427          | Tisdale                     | N/A          | NIL            |
|               | 100         | Elmsthorpe              | NIL          | 15             | 5B            | 273            | Sliding Hills           | N/A          | 4.5            |               | 428          | Star City                   | N/A          | 21             |
| 2B            |             | Francis                 | NIL          | 34             |               | 277            | Emerald                 | NIL          | 34             |               | 456          | Arborfield                  | NIL          | 32             |
|               |             | Francis                 | N/A          | N/A            | 1             | 301            | St.Philips              | NIL          | 1              |               | 457 A        | Connaught                   | NIL          | 12.6           |
|               | 129         | Bratt's Lake            | NIL          | 19             | 1             | 305            | Invermay                | NIL          | 33             |               | 486          | Moose Range                 | N/A          | 34             |
|               | 131         | Baildon                 | NIL          | 14             |               | 307            | Elfros                  | NIL          | 34             |               | 487          | Nipawin                     | N/A          | 2              |
|               | 156 A       | Indian Head             | N/A          | 24.8           |               | 308 A          | Big Quill               | NIL          | 26             | 8B            | 369          | St. Peter                   | NIL          | 24             |
|               | 156 B       | Indian Head             | NIL          | 61             |               | 308 B          | Big Quill               | N/A          | 15             |               | 370 A        | Humboldt                    | NIL          | 14             |
|               | 159         | Sherwood                | NIL          | 15             |               | 331            | Livingston              | NIL          | 20.5           |               | 370 B        | Humboldt                    | NIL          | NIL            |
|               | 160         | Pense                   | NIL          | NIL            |               | 334            | Preeceville             | N/A          | trace          |               | 371          | Bayne                       | NIL          | 9              |
|               |             | Moose Jaw               | NIL          | 14             |               | 336            | Sasman                  | NIL          | 33             |               | 372          | Grant                       | NIL          | 1              |
|               |             | Moose Jaw               | N/A          | NIL            | -             | 337            | Lakeview                | N/A          | 20             |               | 400          | Three Lakes                 | NIL          | 8              |
|               |             | Caron<br>Caron          | NIL          | 42.3           | -             | 366            | Kelvington              | NIL          | 15.5           |               | 429          | Flett's Springs             | NIL          | 7              |
|               | 191         | Marquis                 | NIL<br>N/A   | 21<br>N/A      | 6A            | 367<br>190 A   | Ponass Lake<br>Dufferin | NIL<br>N/A   | 17<br>20       |               | 430<br>459   | Invergordon<br>Kinistino    | NIL<br>NIL   | 6<br>14        |
| 3ASE          |             | Laurier                 | N/A          | 38.4           | - 64          | 190 A          | Dufferin                | NIL          | 16             |               | 460          | Birch Hills                 | NIL          | 2              |
| SAUL          |             | Laurier                 | NIL          | 24.5           | 1             | 190 C          | Dufferin                | NIL          | 31             | 9AE           | 461          | Prince Albert               | NIL          | 3.3            |
| 3ASW          | 10          | Happy Valley            | 4            | 21             | 1             | 190 D          | Dufferin                | NIL          | NIL            | 0712          | 488          | Torch River                 | NIL          | 6              |
|               | 40          | Bengough                | N/A          | NIL            | 1             | 219 A          | Longlaketon             | N/A          | 15             |               | 491 A        | Buckland                    | NIL          | 7              |
|               | 43          | Old Post                | 20.5         | 36             |               | 219 B          | Longlaketon             | NIL          | 20             |               | 491 B        | Buckland                    | N/A          | 1              |
|               | 73 A        | Stonehenge              | 4            | 17.5           |               | 220            | McKillop                | NIL          | 24             |               | 520          | Paddockwood                 | NIL          | trace          |
|               | 73 B        | Stonehenge              | 5            | 19             |               | 221            | Sarnia                  | NIL          | 22.5           |               | 521          | Lakeland                    | NIL          | trace          |
|               | 74          | Wood River              | 3            | 10.5           |               | 222            | Craik                   | NIL          | 32             | 9AW           | 405          | Great Bend                  | NIL          | trace          |
| 3AN           | 102         | Lake Johnston           | NIL          | 22             |               | 251            | Big Arm                 | NIL          | 8              |               | 435          | Redberry                    | N/A          | 2              |
|               | 103         | Sutton                  | NIL          | 5              |               | 252            | Arm River               | N/A          | 10             |               | 436          | Douglas                     | N/A          | NIL            |
|               |             | Hillsborough            | N/A          | 17             |               | 279            | Mount Hope              | N/A          | 8              |               | 437          | North Battleford            | NIL          | 5              |
|               |             | Hillsborough            | NIL          | 26             | -             | 282            | McCraney                | NIL          | 3.8            |               | 463          | Duck Lake                   | NIL          | 4              |
| 3BS           | 193         | Eyebrow<br>Pinto Creek  | NIL<br>12.5  | 15             | 1             | 339<br>340     | Leroy<br>Wolverine      | NIL<br>NIL   | 19.6<br>9      |               | 466<br>467 A | Meeting Lake<br>Round Hill  | NIL          | 4              |
| 303           | 75<br>77    | Wise Creek              | 13.5<br>25   | 22.5<br>38.5   |               | 340            | Viscount                | NIL          | 7.5            |               | 467 A        |                             | NIL<br>NIL   | 5              |
|               | 77<br>78    | Grassy Creek            | 20           | 24             | 1             | 343            | Blucher                 | N/A          | 5              |               | 407 B        | Shellbrook                  | N/A          | 3              |
|               | 106         | Whiska Creek            | 10           | 19             | 6B            |                | Huron                   | N/A          | 2              |               | 496          | Spiritwood                  | NIL          | 6              |
|               | 107         | Lac Pelletier           | N/A          | 6              | 1             | 223 B          | Huron                   | NIL          | 10             |               | 497          | Medstead                    | N/A          | NIL            |
|               | 108         | Bone Creek              | N/A          | 13             | 1             |                |                         | NIL          | NIL            | 9B            | 440          | Hillsdale                   | trace        | trace          |
| 3BN           | 138         | Webb                    | 8            | 17.5           | 1             | 284 A          |                         | trace        | trace          |               | 442          | Manitou Lake                | NIL          | 0.3            |
|               | 165         | Morse                   | N/A          | 13             |               | 284 B          |                         | NIL          | trace          |               | 498          | Parkdale                    | NIL          | 10             |
|               |             | Riverside               | 2            | 6              |               | 285            | Fertile Valley          | trace        | 2              |               | 499          | Mervin                      | NIL          | trace          |
|               |             | Riverside               | 3            | 7.5            |               | 286            | Milden                  | NIL          | 5              |               | 501 A        |                             | NIL          | 2              |
|               | 226         | Victory                 | N/A          | 6              |               | 314            | Dundurn                 | NIL          | 4              |               | 501 B        | Frenchman Butte             | NIL          | trace          |
|               | 228         | Lacadena                | trace        | 1              |               | 344            | Corman Park             | NIL          | 2              |               | 501 C        | Frenchman Butte             | NIL          | NIL            |
|               | 257         | Monet                   | N/A          | 1              | -             | 376            | Eagle Creek             | NIL          | NIL            |               | 502          | Britannia                   | NIL          | trace          |
|               |             |                         |              |                |               | 403            | Rosthern                | NIL          | 3              |               | 561          | Loon Lake                   | NIL          | 3              |
|               |             |                         |              |                |               |                |                         |              |                |               | 588<br>622   | Meadow Lake                 | NIL          | 7              |

622

Beaver River

NIL

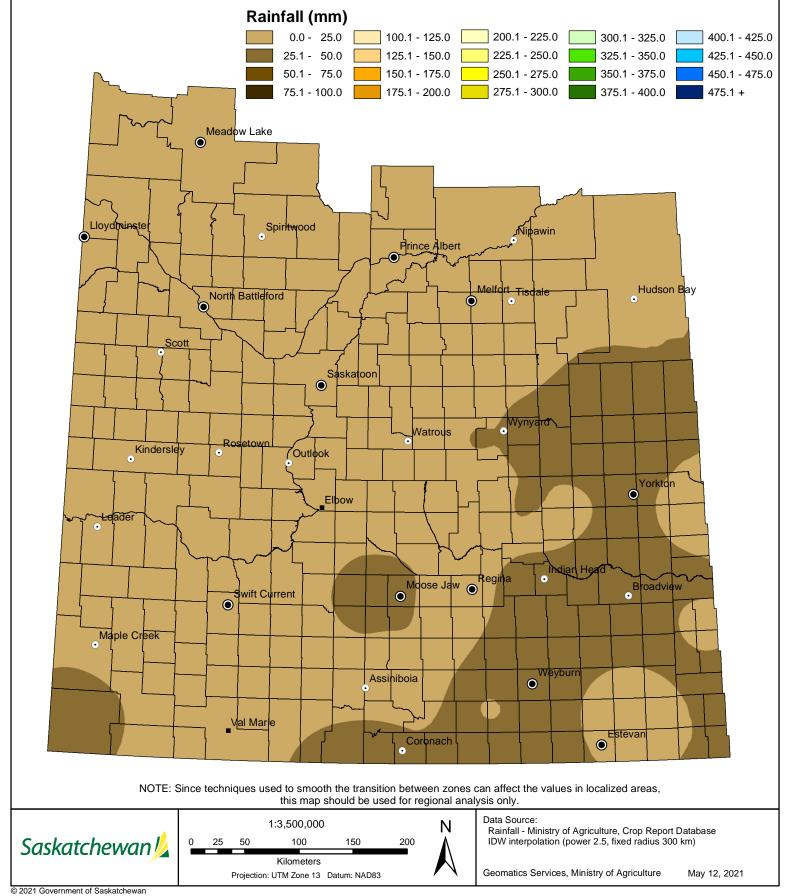
3

Municipality No: A, B, C and D - more than one reporter

These precipitation amounts represent point locations within each municipality and do not necessarily reflect the whole R. M.

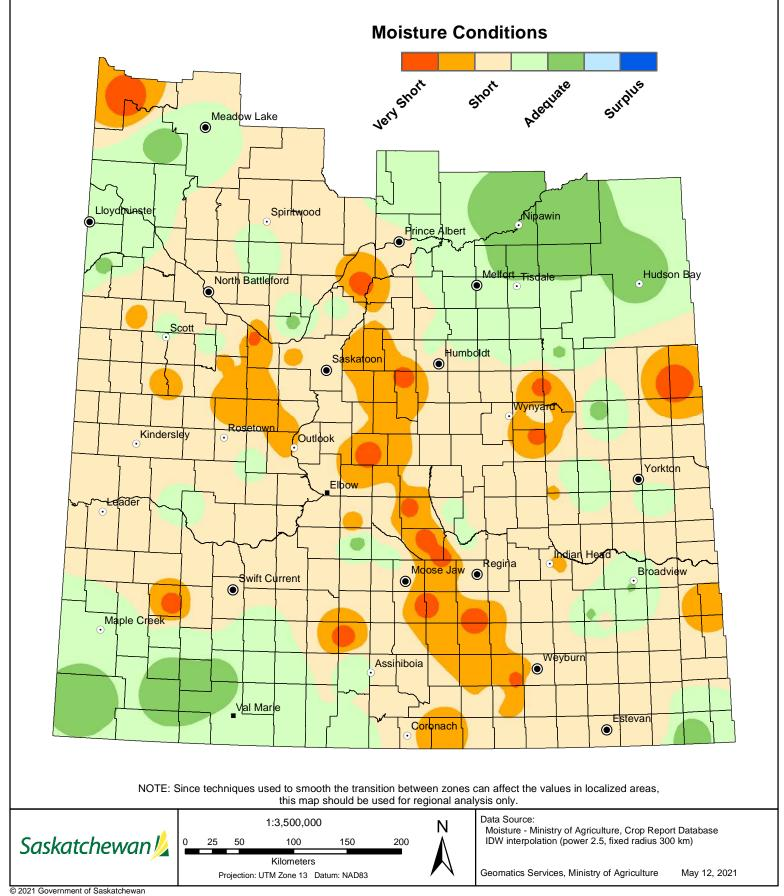
### **Cumulative Rainfall**

### from April 1 to May 10, 2021

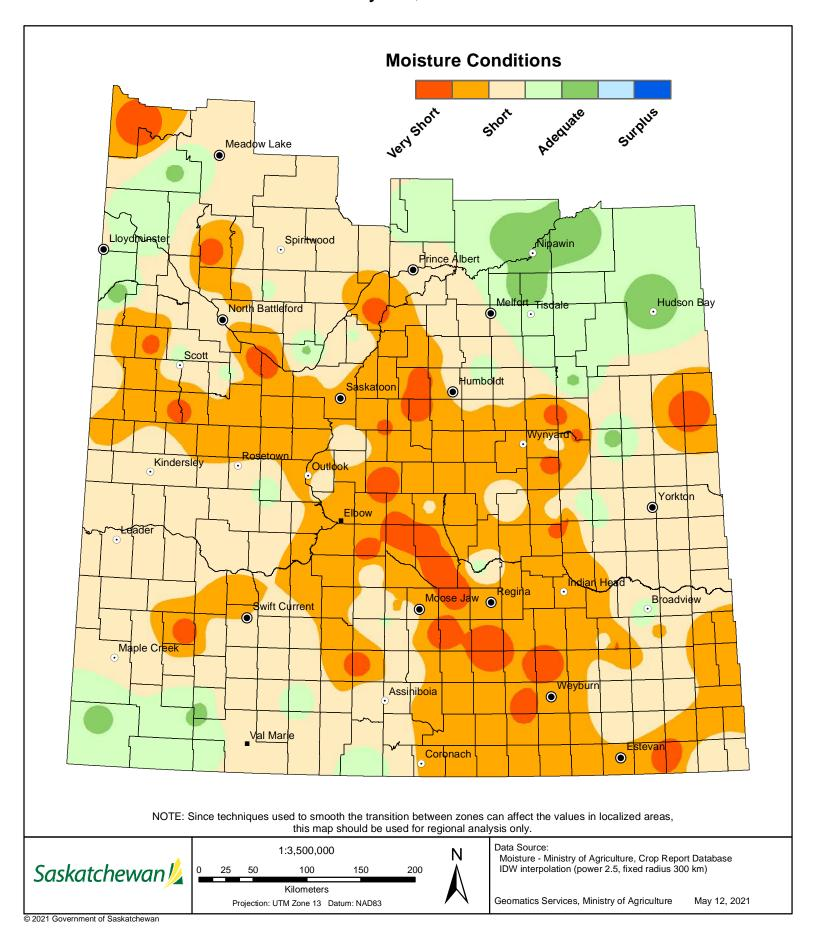


### **Cropland Topsoil Moisture Conditions**

May 10, 2021

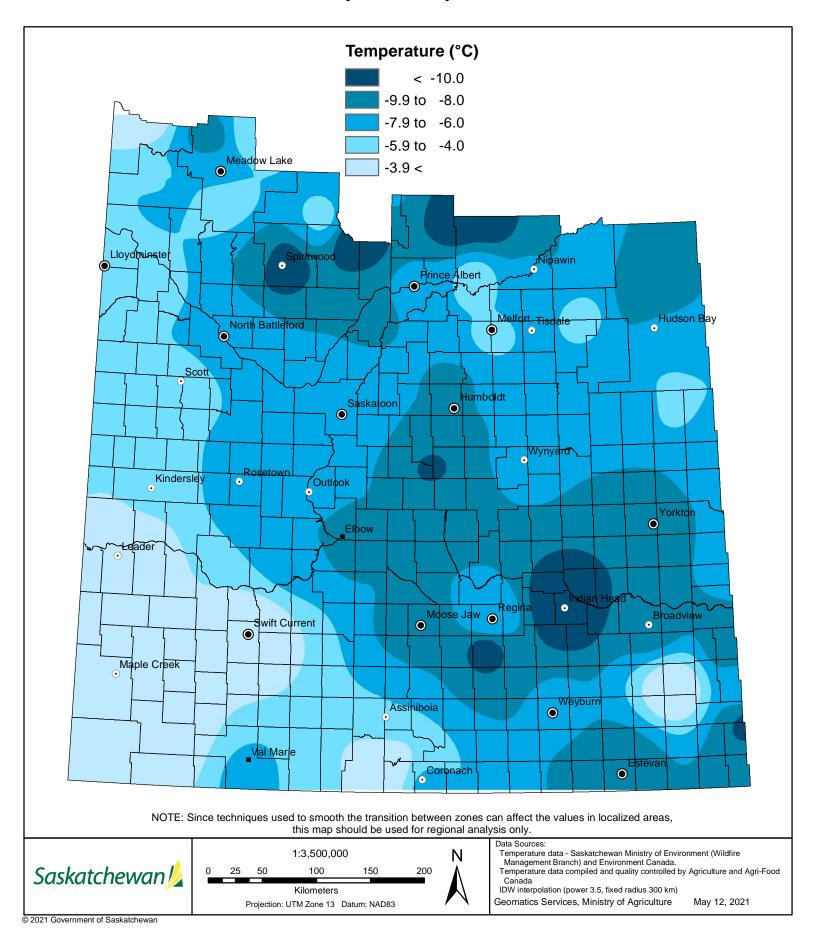


# Hay and Pasture Topsoil Moisture Conditions May 10, 2021



### Minimum Temperature

from May 4 to May 10, 2021



### Maximum Temperature

from May 4 to May 10, 2021

